Schedule 4

Dogs on Leads

SCHEDULE 4- DOGS ON LEAD

Description of Land to which Schedule 4 applies:

- 1. Subject to the exception in paragraph 3 below, each and every length of road (which term includes pavements or footways and car parks) within the administrative area of the Council except public footpaths and bridleways; and
- 2. Public Open Space Areas, Parks, Recreational/Amenity Areas, Gardens as described below.
- 3. Excepted from the description in paragraph 1 above is land that is placed at the disposal of the Forestry Commissioners under section 39(1) of the Forestry Act 1967.

Garstang/Catterall sites:	Map Ref
Catterall Playing Field	GC4
Kepple Lane Playing Field Garstang	GC5
Moss Lane Playing Field Garstang	GC6
Over Wyre sites	
Bob Williamson Park/Playing Field Hambleton	OW2B
Inskip Recreation Area	OW10
Preesall Cemetery	OW11
Smallwood Hey Pilling	OW12
Churchtown Recreation Ground	OW13
Forton Playing Field	OW14
Pilling Memorial Hall Recreation Ground	OW15
Woburn Way Claughton on Brock	OW16
Scotts Green Winmarleigh	OW17
Thornton/Cleveleys sites:	
Cleveleys Promenade from Five Bar Gate to Wyre Boundary	TC14
Hawthorne Park	TC15
Skippool Amenity Site	TC16
Swan Drive Open Space	TC17
Tarnway	TC18
Thornton Little Theatre	TC19
Poulton/Carleton sites:	
Carrabine Park	PLF8
Wyre Civic Centre Grounds	PLF9
Derby Road/Shirley Heights	PLF10
Garstang Rd Cemetery	PLF11
Moorland Road Cemetery	PLF12
Poulton Health & Fitness Centre	PLF13
Tomlinson Gardens	PLF14

Fleetwood sites:	Map Ref
Euston Park	FWD10
Fleetwood Cemetery	FWD11
Mariners Close Open Space	FWD12
Martindale Park	FWD13
Marine Gardens amenity area (including lakes, pitch & putts)	FWD14
Land between Fleetwood Prom and golf course from Rossall	FWD15
Picnic site to Fairway including bridleway	
Marine Hall Gardens	FWD16
Rossall Point Picnic Site	FWD17
Fleetwood Promenade from former pier site to opposite Carr	FWD18
Road	
Westview Park	FWD19
Victoria Street (Pocket Park)	FWD20
Fleetwood Marsh Nature Park – refer to map for exact area	FWD9B
(subject to LCC providing signage, patrols and enforcement)	



GC4 Catterall Queen Elizabeth II Playing Field



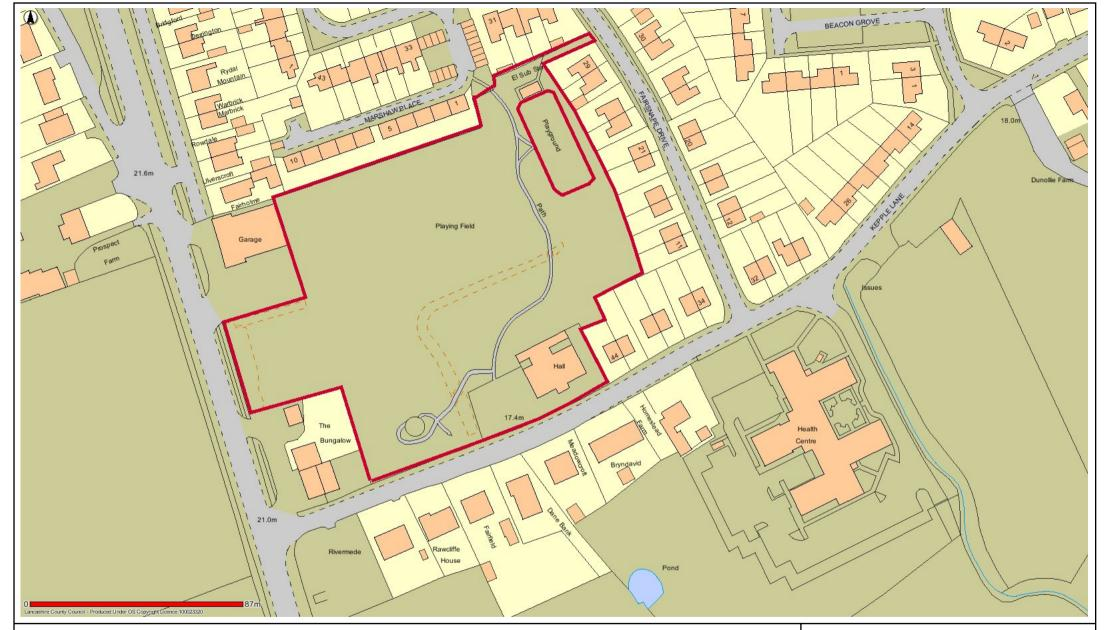
Date: 24/09/2020

This map is reproduced from Ordnance Survey material with the Permission of Ordnance Survey on behalf of the Controller of Her Majesty's Stationery Office (C) Crown Copyright.

Unauthorised reproduction may lead to prosecution or civil proceedings.

Lancashire County Council - OS Licence 100023320 (C)

Centre of map: 349790:443284



GC5 Kepple Lane Playing Field Garstang



Date: 16/05/2017

This map is reproduced from Ordnance Survey material with the Permission of Ordnance Survey on behalf of the Controller of Her Majesty's Stationery Office (C) Crown Copyright.

Unauthorised reproduction may lead to prosecution or civil proceedings.

Lancashire County Council - OS Licence 100023320 (C)

Centre of map: 348537:444825



GC6 Moss Lane Playing Field Garstang



Date: 16/05/2017

This map is reproduced from Ordnance Survey material with the Permission of Ordnance Survey on behalf of the Controller of Her Majesty's Stationery Office (C) Crown Copyright.

Unauthorised reproduction may lead to prosecution or civil proceedings.

Lancashire County Council - OS Licence 100023320 (C)

Centre of map: 348982:445071



OW2B Bob Williamson Park/Playing Field Hambleton



Date: 18/05/2017

This map is reproduced from Ordnance Survey material with the Permission of Ordnance Survey on behalf of the Controller of Her Majesty's Stationery Office (C) Crown Copyright.

Unauthorised reproduction may lead to prosecution or civil proceedings.

Lancashire County Council - OS Licence 100023320 (C)

Centre of map: 337827:442283



OW10 Inskip Recreation Area



Date: 19/05/2017

This map is reproduced from Ordnance Survey material with the Permission of Ordnance Survey on behalf of the Controller of Her Majesty's Stationery Office (C) Crown Copyright.

Unauthorised reproduction may lead to prosecution or civil proceedings.

Lancashire County Council - OS Licence 100023320 (C)

Centre of map: 346404:437942



OW11 Preesall Cemetery



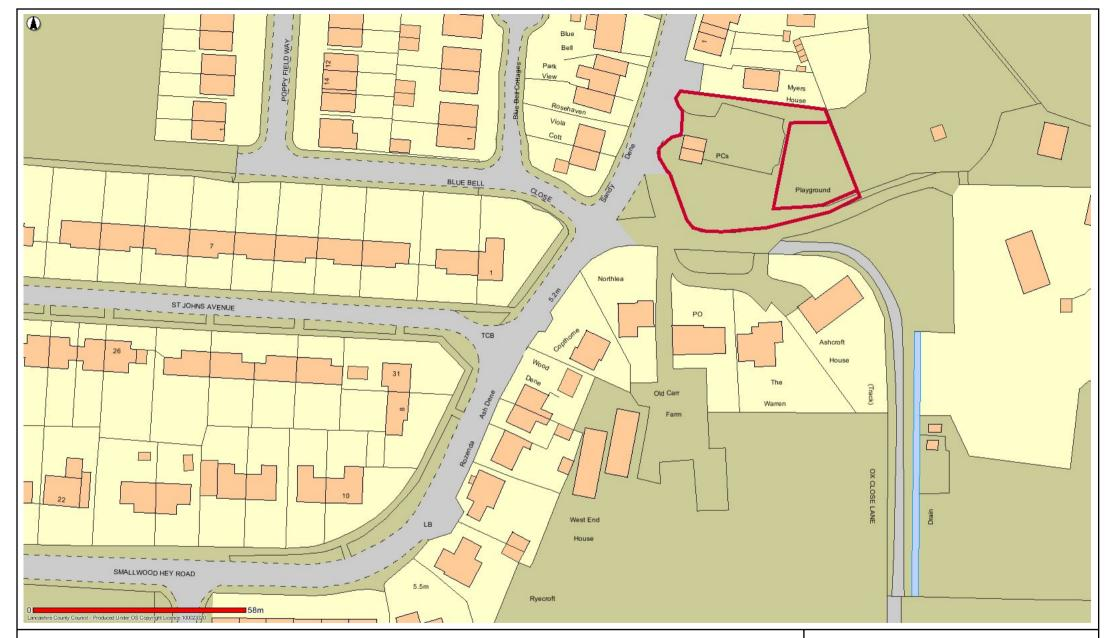
Date: 16/05/2017

This map is reproduced from Ordnance Survey material with the Permission of Ordnance Survey on behalf of the Controller of Her Majesty's Stationery Office (C) Crown Copyright.

Unauthorised reproduction may lead to prosecution or civil proceedings.

Lancashire County Council - OS Licence 100023320 (C)

Centre of map: 336835:446172



OW12 Smallwood Hey Pilling



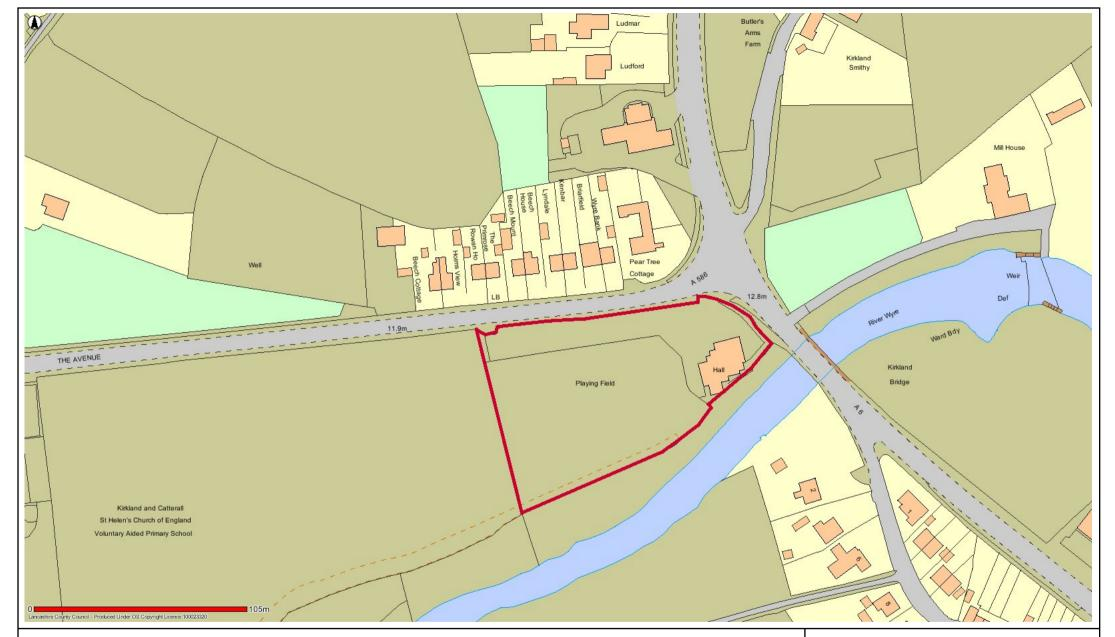
Date: 17/05/2017

This map is reproduced from Ordnance Survey material with the Permission of Ordnance Survey on behalf of the Controller of Her Majesty's Stationery Office (C) Crown Copyright.

Unauthorised reproduction may lead to prosecution or civil proceedings.

Lancashire County Council - OS Licence 100023320 (C)

Centre of map: 340344:448283



OW13 Churchtown Recreation Ground



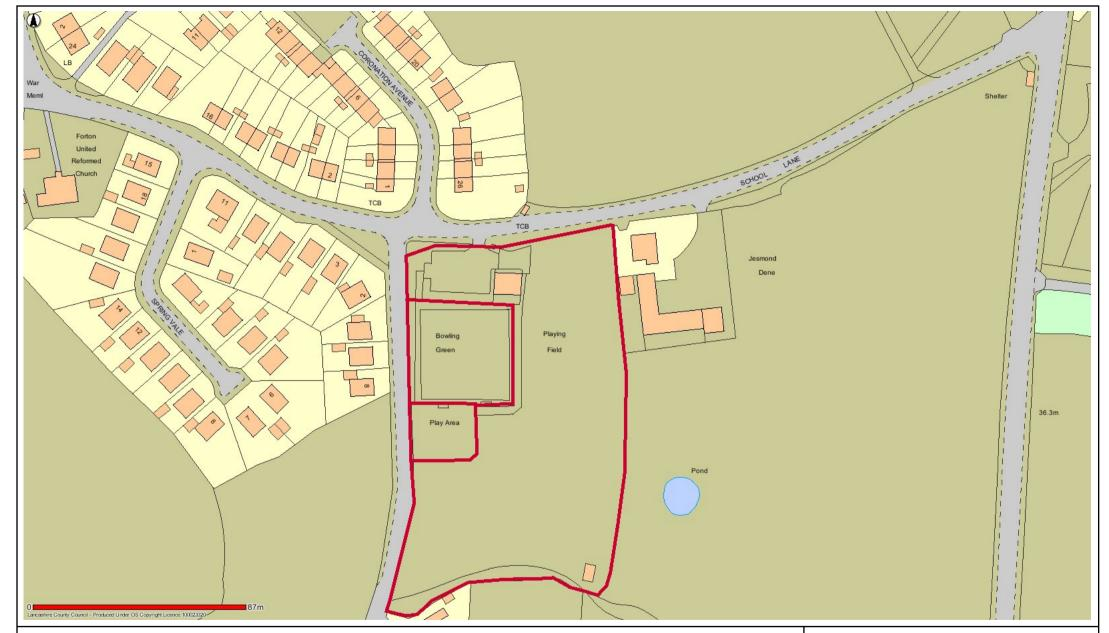
Date: 16/05/2017

This map is reproduced from Ordnance Survey material with the Permission of Ordnance Survey on behalf of the Controller of Her Majesty's Stationery Office (C) Crown Copyright.

Unauthorised reproduction may lead to prosecution or civil proceedings.

Lancashire County Council - OS Licence 100023320 (C)

Centre of map: 348715:443050



OW14 Forton Playing Field



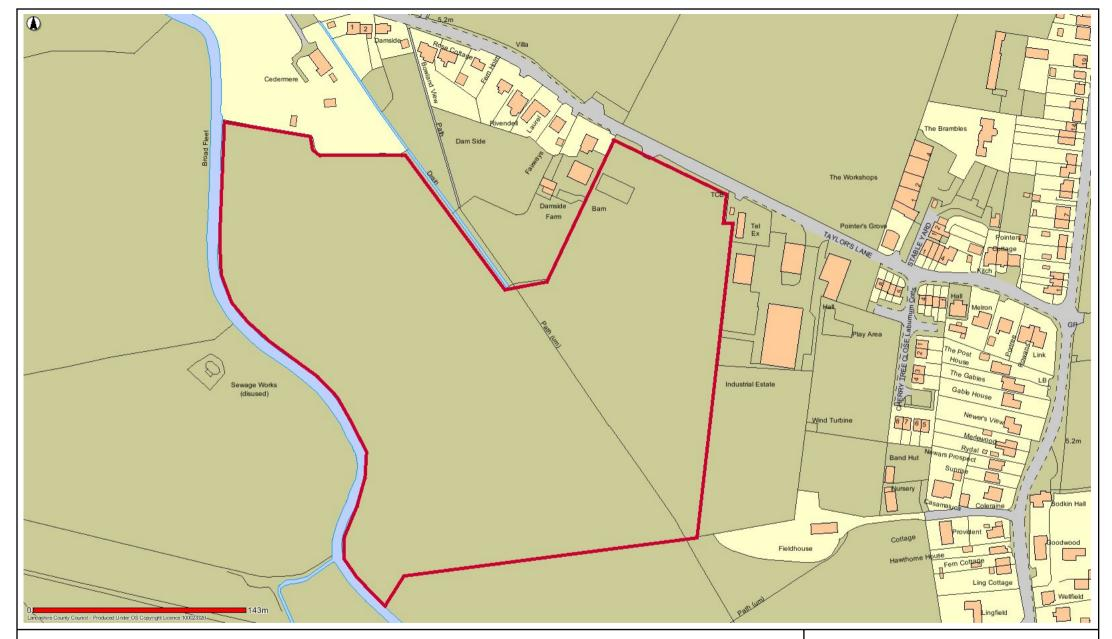
Date: 16/05/2017

This map is reproduced from Ordnance Survey material with the Permission of Ordnance Survey on behalf of the Controller of Her Majesty's Stationery Office (C) Crown Copyright.

Unauthorised reproduction may lead to prosecution or civil proceedings.

Lancashire County Council - OS Licence 100023320 (C)

Centre of map: 349029:451171



OW15 Pilling Memorial Hall recreation ground



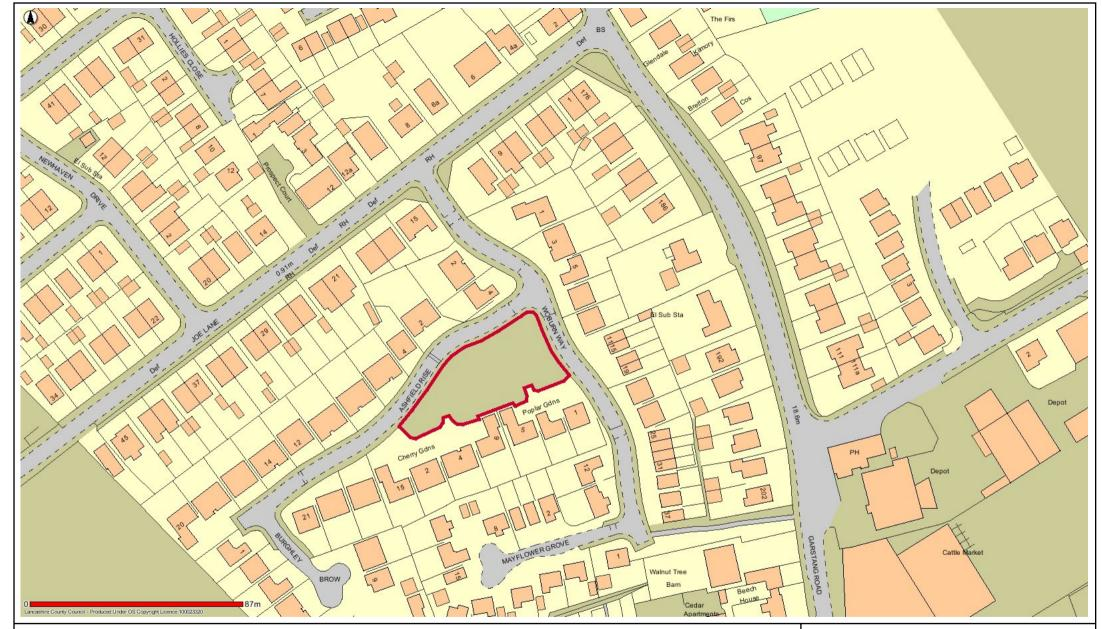
Date: 22/05/2017

This map is reproduced from Ordnance Survey material with the Permission of Ordnance Survey on behalf of the Controller of Her Majesty's Stationery Office (C) Crown Copyright.

Unauthorised reproduction may lead to prosecution or civil proceedings.

Lancashire County Council - OS Licence 100023320 (C)

Centre of map: 340945:448435



OW16 Woburn Way Claughton on Brock



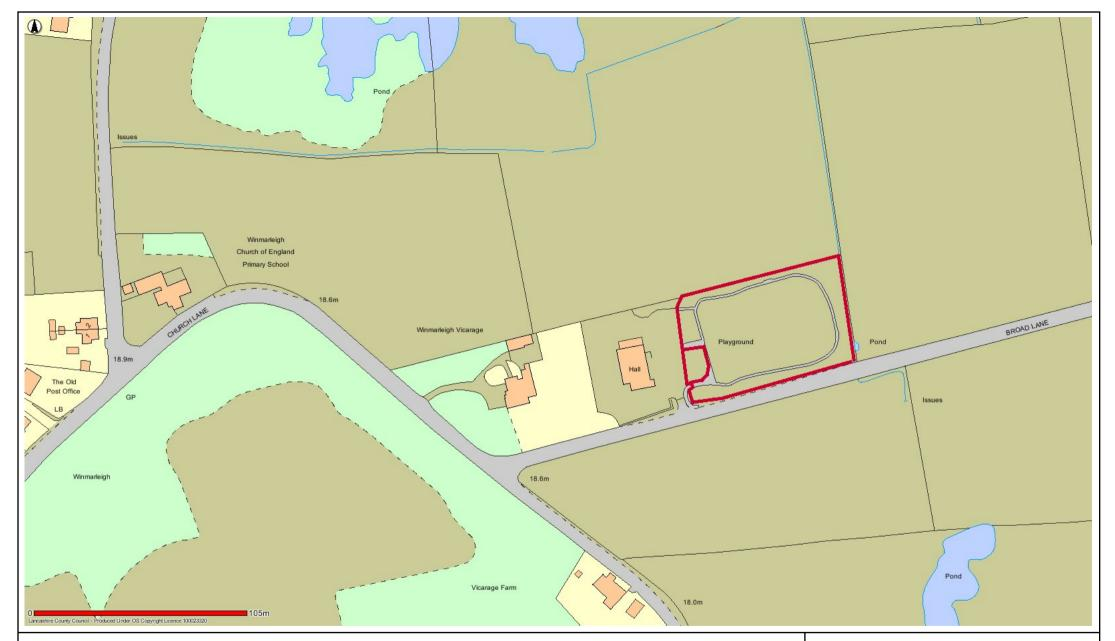
Date: 16/05/2017

This map is reproduced from Ordnance Survey material with the Permission of Ordnance Survey on behalf of the Controller of Her Majesty's Stationery Office (C) Crown Copyright.

Unauthorised reproduction may lead to prosecution or civil proceedings.

Lancashire County Council - OS Licence 100023320 (C)

Centre of map: 350029:442531



OW17 Scotts Green Winmarleigh



Date: 16/05/2017

This map is reproduced from Ordnance Survey material with the Permission of Ordnance Survey on behalf of the Controller of Her Majesty's Stationery Office (C) Crown Copyright.

Unauthorised reproduction may lead to prosecution or civil proceedings.

Unauthorised reproduction may lead to prosecution or civil proceedings.

Lancashire County Council - OS Licence 100023320 (C)

Centre of map: 347500:448164



TC14 Cleveleys Promenade from Five Bar Gate Rossall Beach to Wyre Boundary



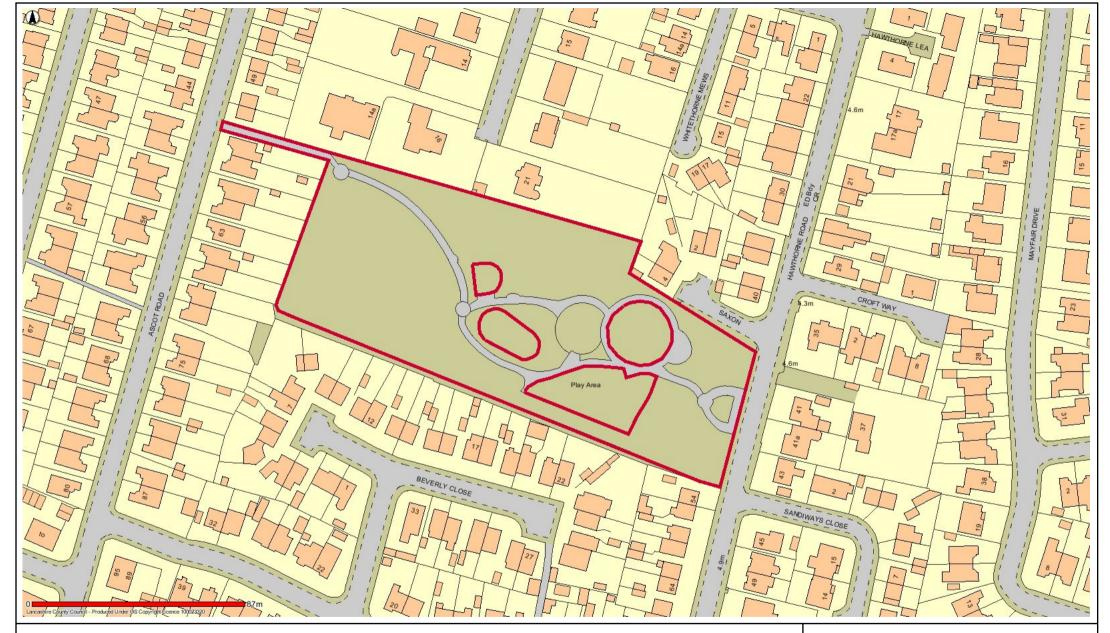
Date: 19/05/2017

This map is reproduced from Ordnance Survey material with the Permission of Ordnance Survey on behalf of the Controller of Her Majesty's Stationery Office (C) Crown Copyright.

Unauthorised reproduction may lead to prosecution or civil proceedings.

Lancashire County Council - OS Licence 100023320 (C)

Centre of map: 331549:443604



TC15 Hawthorne Park Thornton



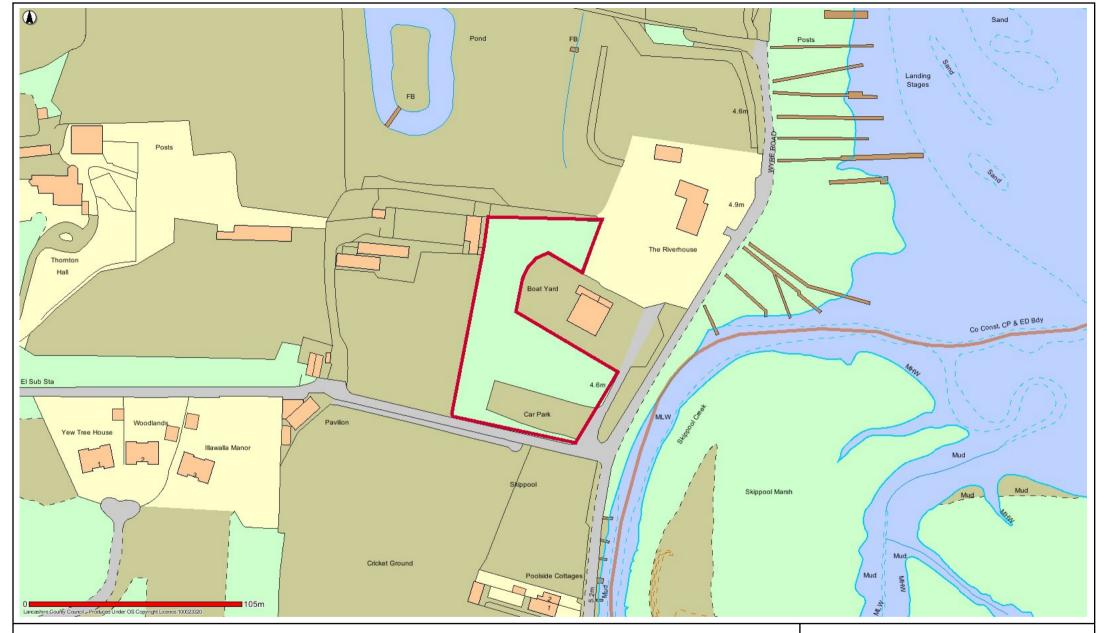
Date: 16/05/2017

This map is reproduced from Ordnance Survey material with the Permission of Ordnance Survey on behalf of the Controller of Her Majesty's Stationery Office (C) Crown Copyright.

Unauthorised reproduction may lead to prosecution or civil proceedings.

Lancashire County Council - OS Licence 100023320 (C)

Centre of map: 333935:441859



TC16 Skippool Amenity Site



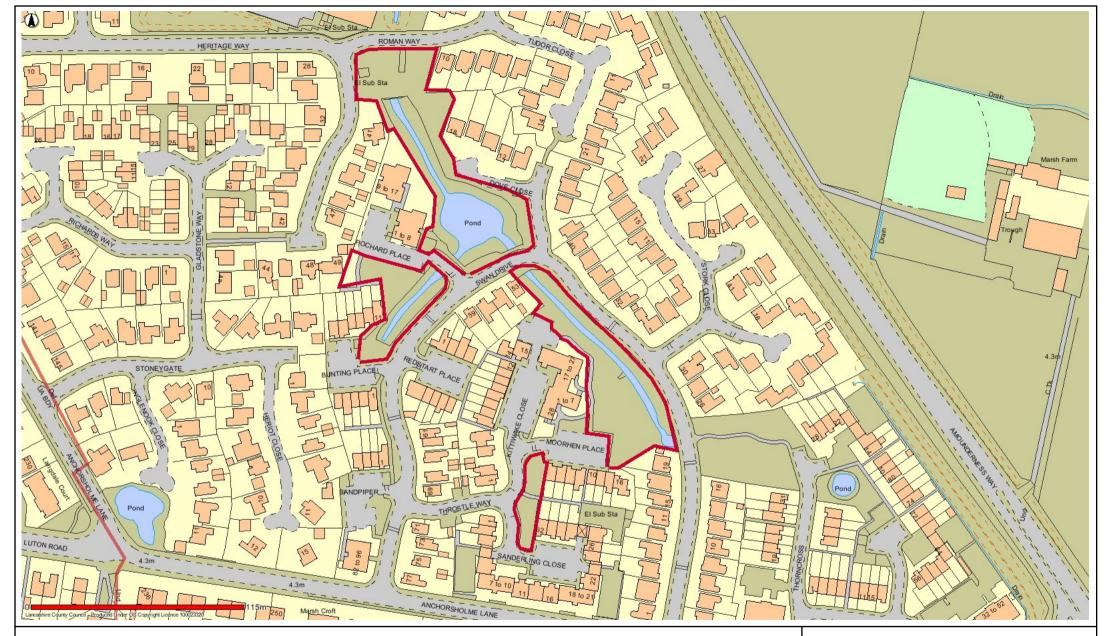
Date: 16/05/2017

This map is reproduced from Ordnance Survey material with the Permission of Ordnance Survey on behalf of the Controller of Her Majesty's Stationery Office (C) Crown Copyright.

Unauthorised reproduction may lead to prosecution or civil proceedings.

Lancashire County Council - OS Licence 100023320 (C)

Centre of map: 335690:441097



TC17 Swan Drive Open Space



Date: 19/05/2017

This map is reproduced from Ordnance Survey material with the Permission of Ordnance Survey on behalf of the Controller of Her Majesty's Stationery Office (C) Crown Copyright.

Unauthorised reproduction may lead to prosecution or civil proceedings.

Lancashire County Council - OS Licence 100023320 (C)

Centre of map: 332810:442118



TC18 Tarnway Thornton



Date: 16/05/2017

This map is reproduced from Ordnance Survey material with the Permission of Ordnance Survey on behalf of the Controller of Her Majesty's Stationery Office (C) Crown Copyright.

Unauthorised reproduction may lead to prosecution or civil proceedings.

Lancashire County Council - OS Licence 100023320 (C)

Centre of map: 334853:441576



TC19 Thornton Little Theatre



Date: 19/05/2017

This map is reproduced from Ordnance Survey material with the Permission of Ordnance Survey on behalf of the Controller of Her Majesty's Stationery Office (C) Crown Copyright.

Unauthorised reproduction may lead to prosecution or civil proceedings.

Lancashire County Council - OS Licence 100023320 (C)

Centre of map: 333628:442271



PLF8 Carrabine Park Carleton



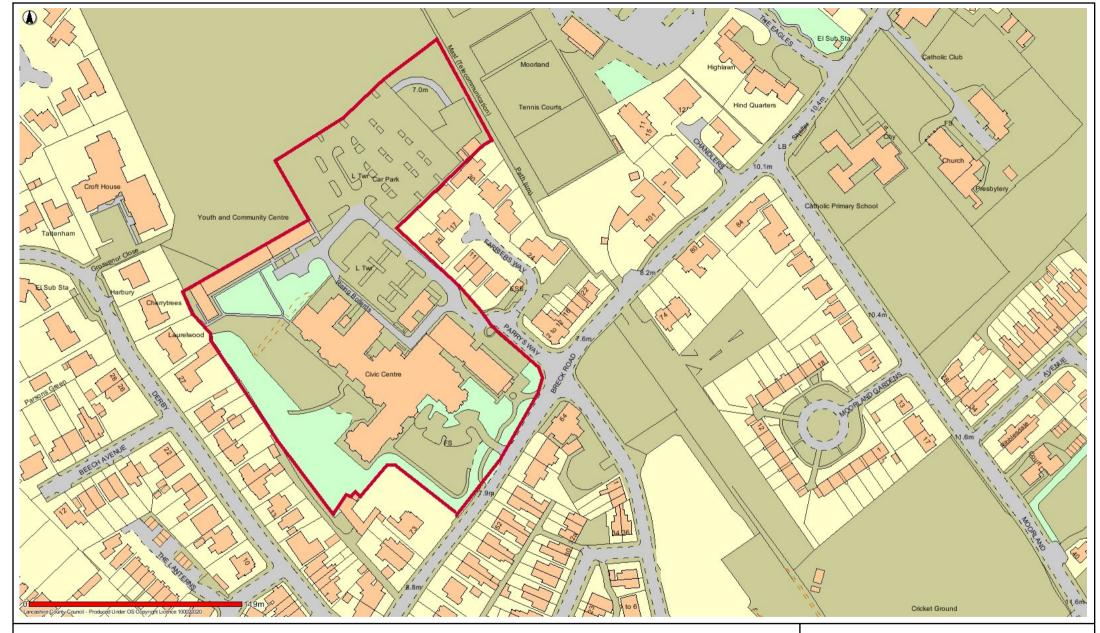
Date: 16/05/2017

This map is reproduced from Ordnance Survey material with the Permission of Ordnance Survey on behalf of the Controller of Her Majesty's Stationery Office (C) Crown Copyright.

Unauthorised reproduction may lead to prosecution or civil proceedings.

Lancashire County Council - OS Licence 100023320 (C)

Centre of map: 333792:440248



PLF9 Wyre Civic Centre Grounds



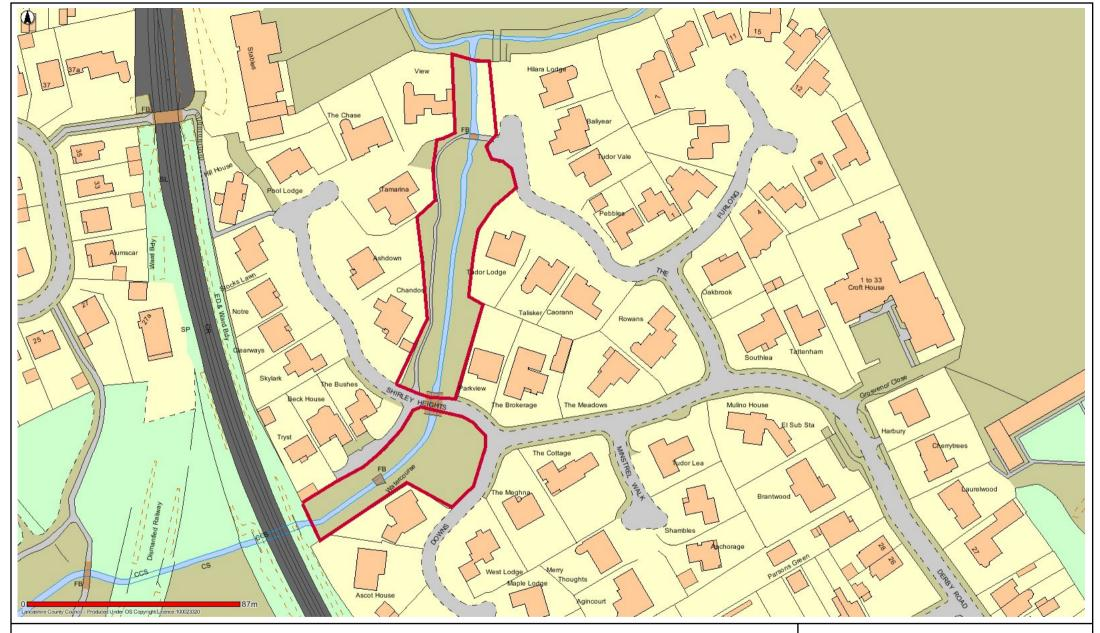
Date: 16/05/2017

This map is reproduced from Ordnance Survey material with the Permission of Ordnance Survey on behalf of the Controller of Her Majesty's Stationery Office (C) Crown Copyright.

Unauthorised reproduction may lead to prosecution or civil proceedings.

Lancashire County Council - OS Licence 100023320 (C)

Centre of map: 335067:439905



PLF10 Derby Rd/Shirley Heights



Date: 18/05/2017

This map is reproduced from Ordnance Survey material with the Permission of Ordnance Survey on behalf of the Controller of Her Majesty's Stationery Office (C) Crown Copyright.

Unauthorised reproduction may lead to prosecution or civil proceedings.

Lancashire County Council - OS Licence 100023320 (C)

Centre of map: 334688:439965



PLF11 Garstang Road Cemetery



Date: 16/05/2017

This map is reproduced from Ordnance Survey material with the Permission of Ordnance Survey on behalf of the Controller of Her Majesty's Stationery Office (C) Crown Copyright.

Unauthorised reproduction may lead to prosecution or civil proceedings.

Lancashire County Council - OS Licence 100023320 (C)

Centre of map: 336343:439238



PLF12 Moorland Road Cemetery



Date: 16/05/2017

This map is reproduced from Ordnance Survey material with the Permission of Ordnance Survey on behalf of the Controller of Her Majesty's Stationery Office (C) Crown Copyright.

Unauthorised reproduction may lead to prosecution or civil proceedings.

Lancashire County Council - OS Licence 100023320 (C)

Centre of map: 335379:439814



PLF13 Poulton Health and Fitness Centre



Date: 19/05/2017

This map is reproduced from Ordnance Survey material with the Permission of Ordnance Survey on behalf of the Controller of Her Majesty's Stationery Office (C) Crown Copyright.

Unauthorised reproduction may lead to prosecution or civil proceedings.

Lancashire County Council - OS Licence 100023320 (C)

Centre of map: 335148:440058



PLF14 Tomlinson Gardens



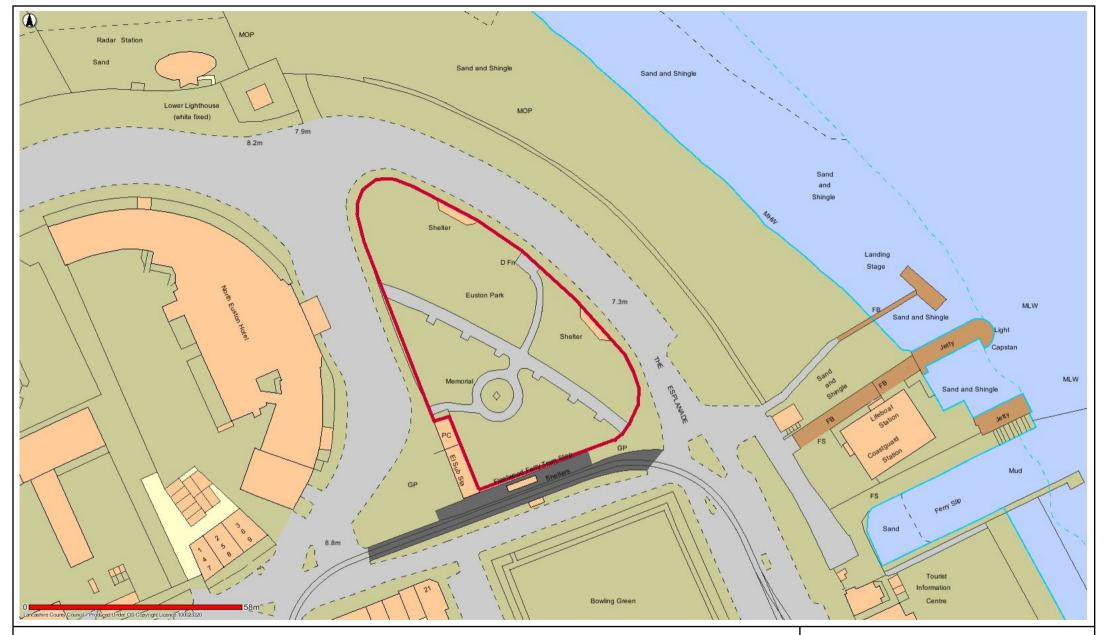
Date: 16/05/2017

This map is reproduced from Ordnance Survey material with the Permission of Ordnance Survey on behalf of the Controller of Her Majesty's Stationery Office (C) Crown Copyright.

Unauthorised reproduction may lead to prosecution or civil proceedings.

Lancashire County Council - OS Licence 100023320 (C)

Centre of map: 335094:439528



FWD10 Euston Park



Date: 17/05/2017

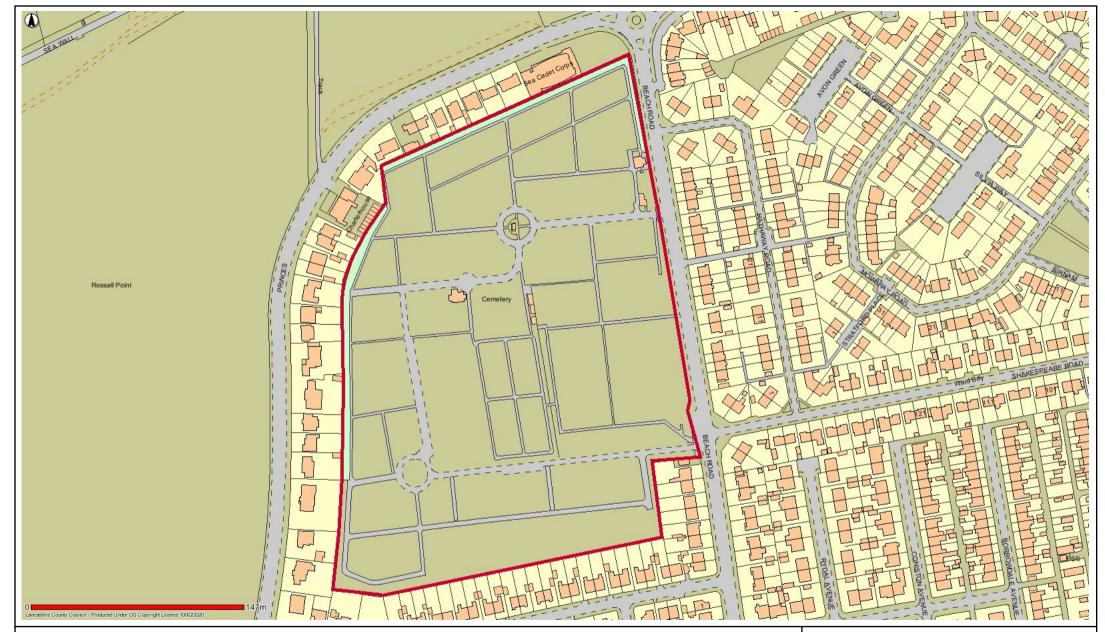
This map is reproduced from Ordnance Survey material with the Permission of Ordnance Survey on behalf of the Controller of Her Majesty's Stationery Office (C) Crown Copyright.

Unauthorised reproduction may lead to prosecution or civil proceedings.

Unauthorised reproduction may lead to prosecution or civil proceedings.

Lancashire County Council - OS Licence 100023320 (C)

Centre of map: 333917:448458



FWD11 Fleetwood Cemetery



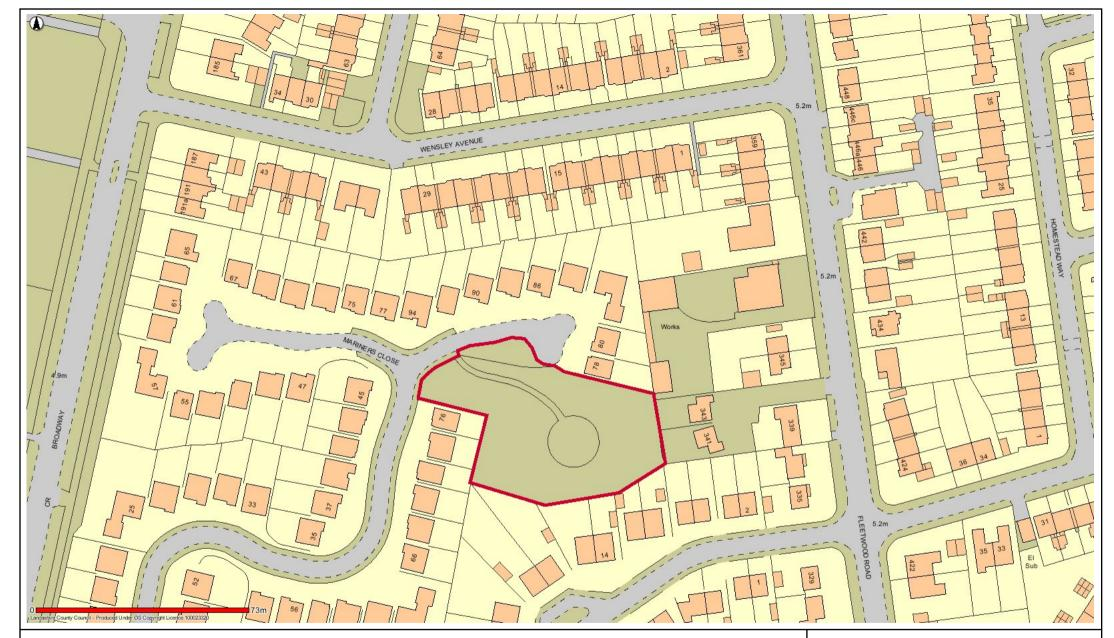
Date: 17/05/2017

This map is reproduced from Ordnance Survey material with the Permission of Ordnance Survey on behalf of the Controller of Her Majesty's Stationery Office (C) Crown Copyright.

Unauthorised reproduction may lead to prosecution or civil proceedings.

Lancashire County Council - OS Licence 100023320 (C)

Centre of map: 331925:447783



FWD12 Mariners Close Open Space



Date: 17/05/2017

This map is reproduced from Ordnance Survey material with the Permission of Ordnance Survey on behalf of the Controller of Her Majesty's Stationery Office (C) Crown Copyright.

Unauthorised reproduction may lead to prosecution or civil proceedings.

Lancashire County Council - OS Licence 100023320 (C)

Centre of map: 332214:446328



FWD13 Martindale Park



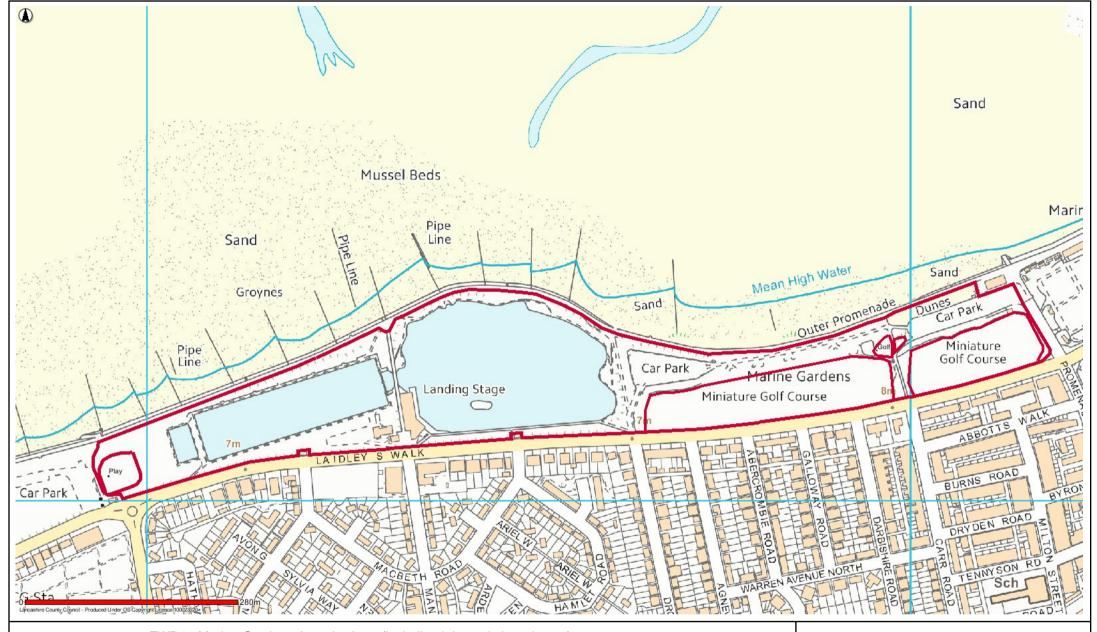
Date: 17/05/2017

This map is reproduced from Ordnance Survey material with the Permission of Ordnance Survey on behalf of the Controller of Her Majesty's Stationery Office (C) Crown Copyright.

Unauthorised reproduction may lead to prosecution or civil proceedings.

Lancashire County Council - OS Licence 100023320 (C)

Centre of map: 331327:446822



FWD14 Marine Gardens Amenity Area (including lakes, pitch and putts)



Date: 19/05/2017

This map is reproduced from Ordnance Survey material with the Permission of Ordnance Survey on behalf of the Controller of Her Majesty's Stationery Office (C) Crown Copyright.

Unauthorised reproduction may lead to prosecution or civil proceedings.

Lancashire County Council - OS Licence 100023320 (C)

Centre of map: 332527:448250



FWD15 Land between Fleetwood Prom and golf course from Rossall Picnic Site to Fairway including bridleway



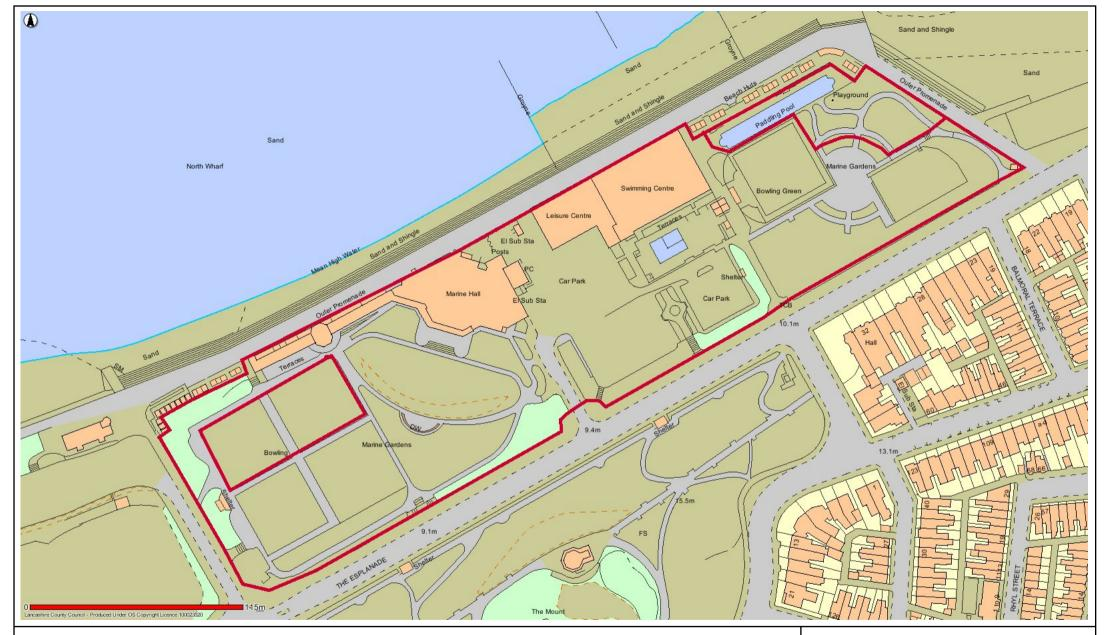
Date: 19/05/2017

This map is reproduced from Ordnance Survey material with the Permission of Ordnance Survey on behalf of the Controller of Her Majesty's Stationery Office (C) Crown Copyright.

Unauthorised reproduction may lead to prosecution or civil proceedings.

Lancashire County Council - OS Licence 100023320 (C)

Centre of map: 331358:447467



FWD16 Marine Hall Gardens



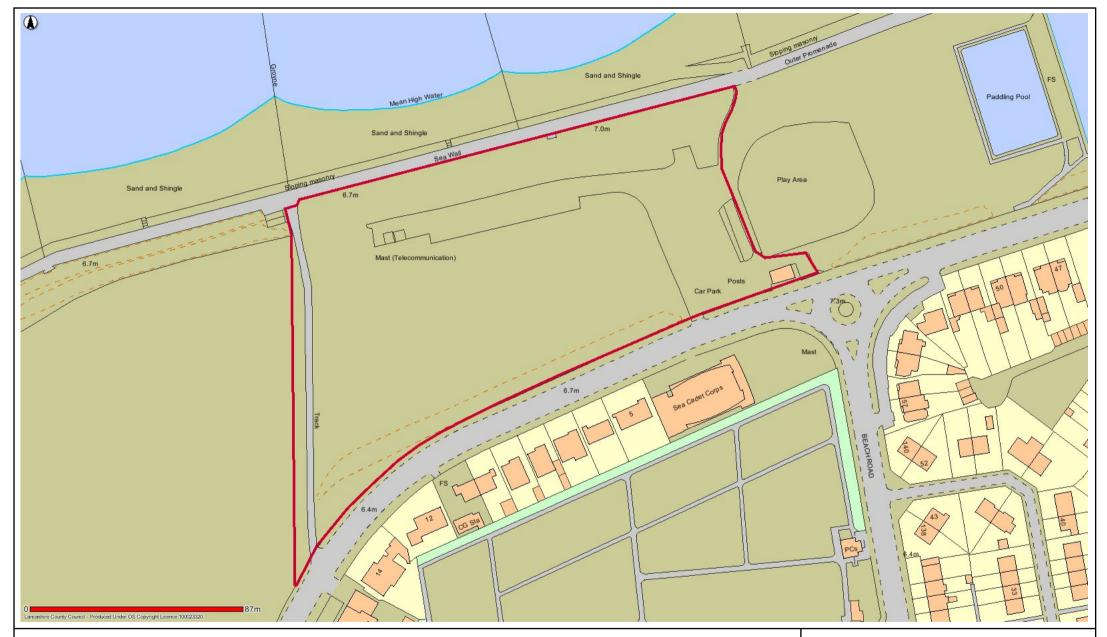
Date: 19/05/2017

This map is reproduced from Ordnance Survey material with the Permission of Ordnance Survey on behalf of the Controller of Her Majesty's Stationery Office (C) Crown Copyright.

Unauthorised reproduction may lead to prosecution or civil proceedings.

Lancashire County Council - OS Licence 100023320 (C)

Centre of map: 333363:448349



FWD17 Rossall Point Picnic Site



Date: 18/09/2017

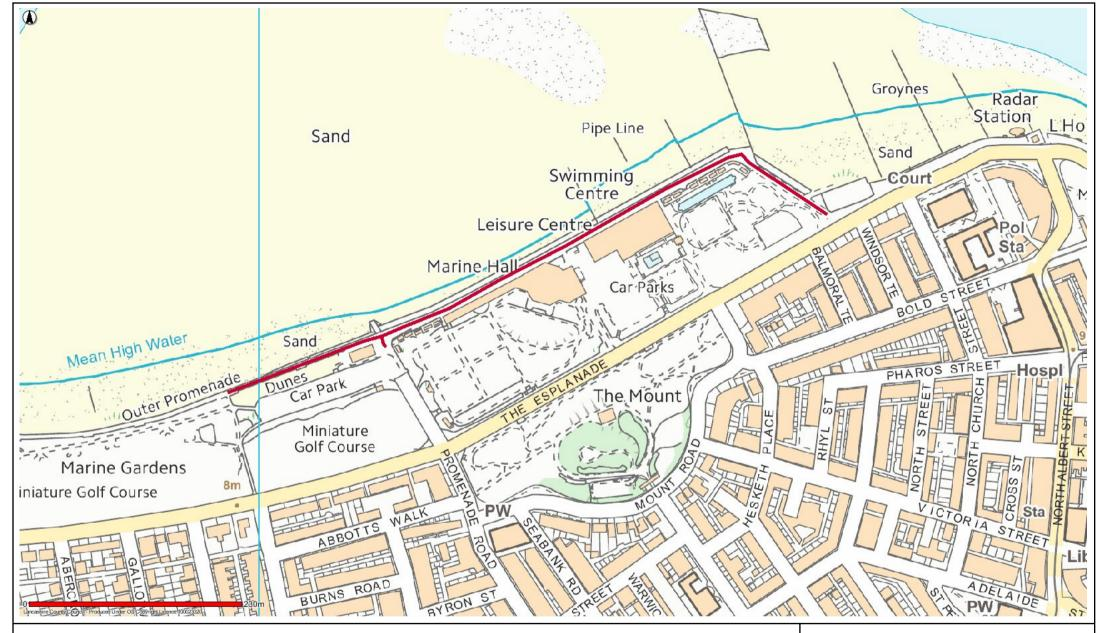
This map is reproduced from Ordnance Survey material with the Permission of Ordnance Survey on behalf of the Controller of Her Majesty's Stationery Office (C) Crown Copyright.

Unauthorised reproduction may lead to prosecution or civil proceedings.

Unauthorised reproduction may lead to prosecution or civil proceedings.

Lancashire County Council - OS Licence 100023320 (C)

Centre of map: 331861:447983



FWD18 Fleetwood Promenade from former pier site to opposite Carr Road



Date: 19/05/2017

This map is reproduced from Ordnance Survey material with the Permission of Ordnance Survey on behalf of the Controller of Her Majesty's Stationery Office (C) Crown Copyright.

Unauthorised reproduction may lead to prosecution or civil proceedings.

Lancashire County Council - OS Licence 100023320 (C)

Centre of map: 333317:448330



FWD19 Westview Park



Date: 17/05/2017

This map is reproduced from Ordnance Survey material with the Permission of Ordnance Survey on behalf of the Controller of Her Majesty's Stationery Office (C) Crown Copyright.

Unauthorised reproduction may lead to prosecution or civil proceedings.

Lancashire County Council - OS Licence 100023320 (C)

Centre of map: 332142:446824



FWD20 Pocket Park (Victoria St)



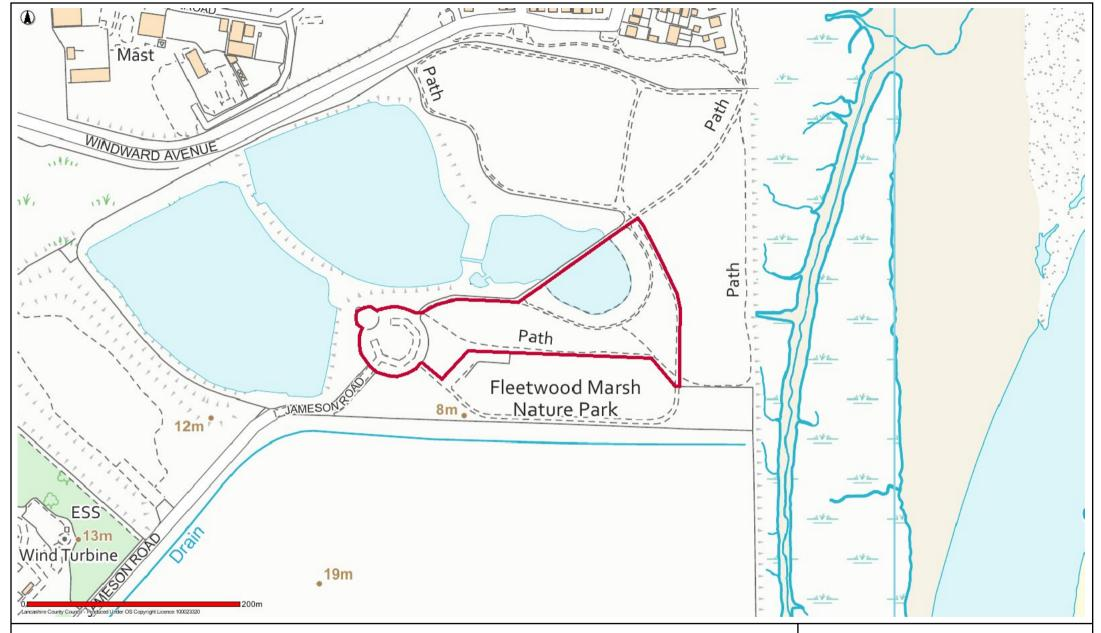
This map is reproduced from Ordnance Survey material with the Permission of Ordnance Survey on behalf of the Controller of Her Majesty's Stationery Office (C) Crown Copyright.

Unauthorised reproduction may lead to prosecution or civil proceedings.

Lancashire County Council - OS Licence 100023320 (C)

Centre of map: 333861:448095

Date: 17/05/2017



FWD9B Fleetwood Marsh Nature Park



Date: 23/09/2020

This map is reproduced from Ordnance Survey material with the Permission of Ordnance Survey on behalf of the Controller of Her Majesty's Stationery Office (C) Crown Copyright.

Unauthorised reproduction may lead to prosecution or civil proceedings.

Lancashire County Council - OS Licence 100023320 (C)

Centre of map: 333677:446501