# Schedule 3

**Dogs on Leads by Direction** 

#### SCHEDULE 3 -

### DOGS ON LEAD BY DIRECTION

## **Description of Land to which Schedule 3 applies:**

1. The areas of land listed below, which are open to the air and to which the pubic are entitled or permitted to have access (with or without payment) within the Borough of Wyre

Garstang/Catterall sites:	Map Ref
Canterbury Way Garstang	GC1
Derbyshire Avenue Garstang	GC2
Garstang Riverside Area	GC3

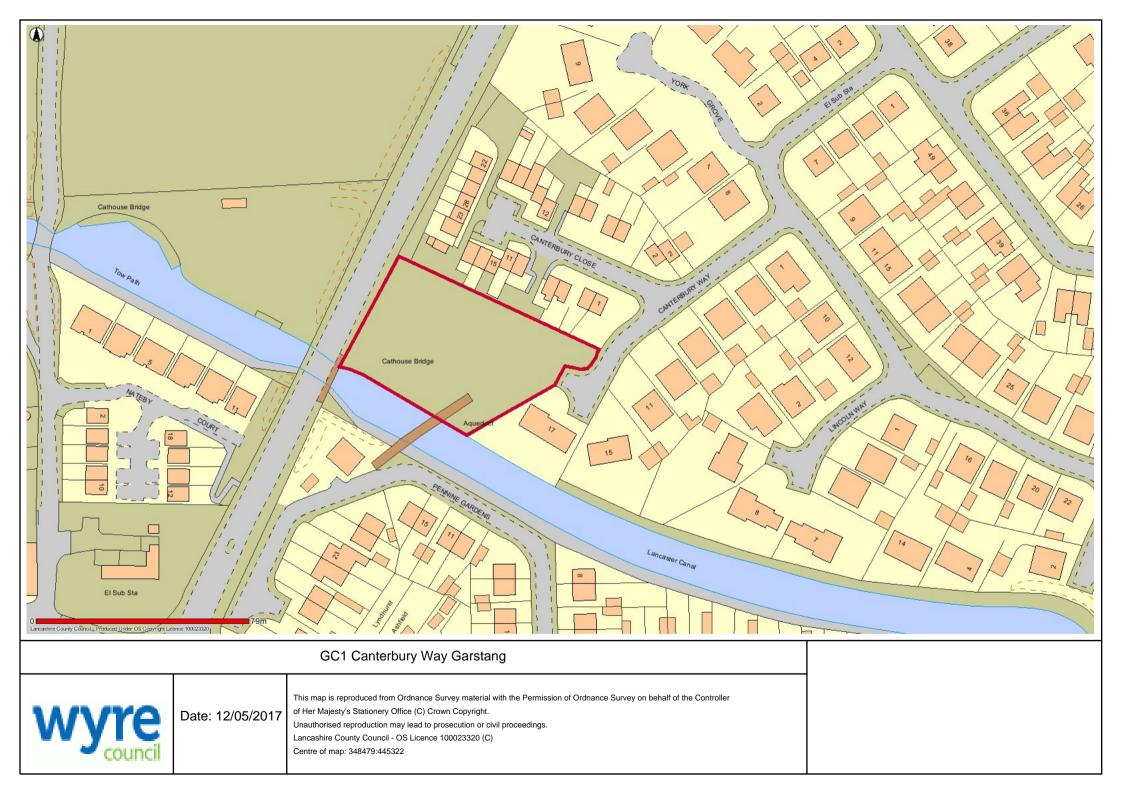
Over Wyre sites	
Bilsborrow Recreational Ground	OW1
Bob Williamson Park/Playing Field Hambleton, dog exercise	OW2A
area only	
Lancaster Avenue Great Eccleston	OW3
Pennine View Playing Fields Great Eccleston	OW4
Preesall Playing Fields	OW5
Shorrocks Avenue Playing Field St Michaels	OW6
Stalmine Playing Field	OW7

Thornton/Cleveleys Area sites	
Bourne Way Playing Fields	TC1
Branksome Avenue	TC2
Church Road Playing Field	TC3
Croasdale Drive Playing Field	TC4
Hargreaves St./Holly Road	TC5
Jubilee Gardens	TC6
Kenyon Park	TC7
King Georges Playing Field	TC8
North Drive Park	TC9
Pheasants Wood	TC10
The Towers	TC11
Wyre Estuary Country Park	TC12
Cleveleys Beach from Café Cove to Wyre boundary (out of ban	TC13A
season only)	

Poulton/Carleton sites:	
Caldicott Way/Donnington Road	PLF1
Civic Centre Playing Field	PLF2
Compley Ave POS	PLF3
Cottam Hall Playing Field	PLF4
Farnham Way	PLF5
Jean Stansfield/Vicarage Park	PLF6
Tithebarn Park	PLF7

Fleetwood sites:	Map Ref
Eskdale Avenue Park	FWD1
KGV Playing Field	FWD2
Memorial Park	FWD3
Mount Gardens	FWD4
Rossall Ecology Park	FWD5
Roundway	FWD6
Fleetwood Beach east side of slipway opposite end of	FWD7A
Promenade Road eastward to the west wide of the former pier	
(out of ban season only)	
Fleetwood Promenade from opposite Carr Road to the Five	FWD8
Bar Gate Rossall Beach	
Fleetwood Marsh Nature Park – refer to map for exact area	FWD9A
(subject to LCC for providing patrols and enforcement)	

2. This Order does not apply to any land that is placed at the disposal of the Forestry Commissioners under section 39(1) of the Forestry Act 1967.





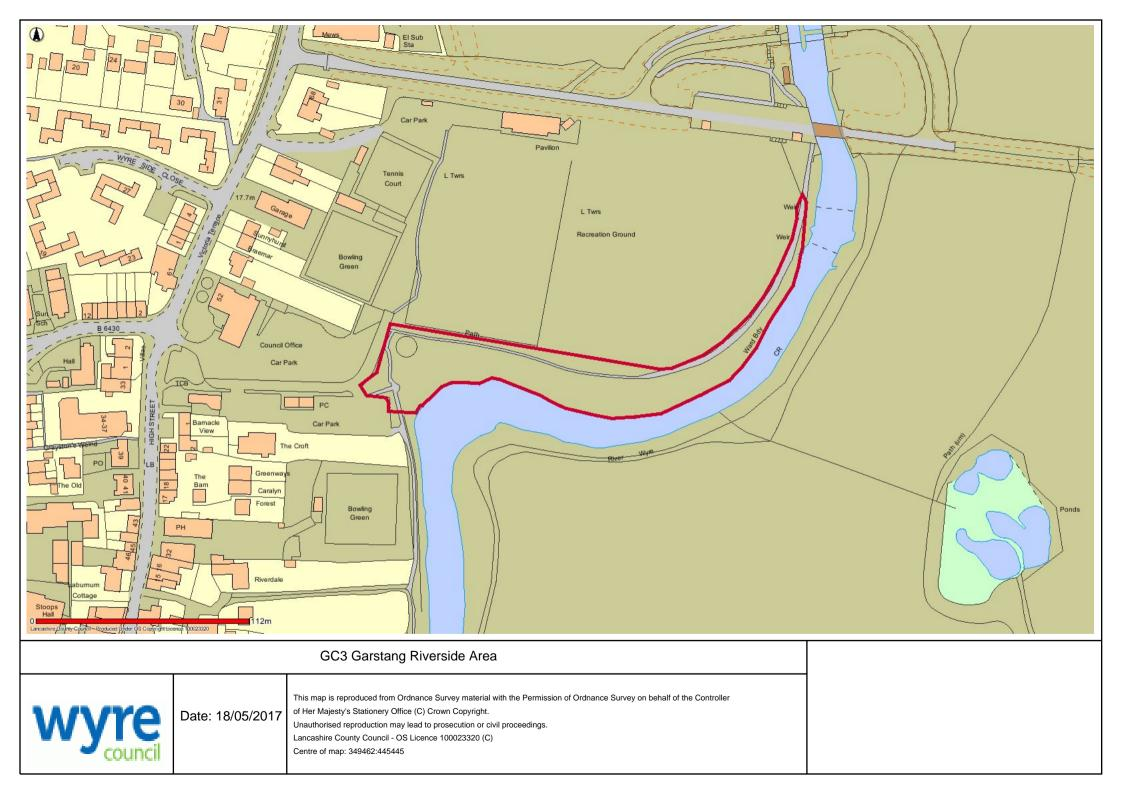
Date: 12/05/2017

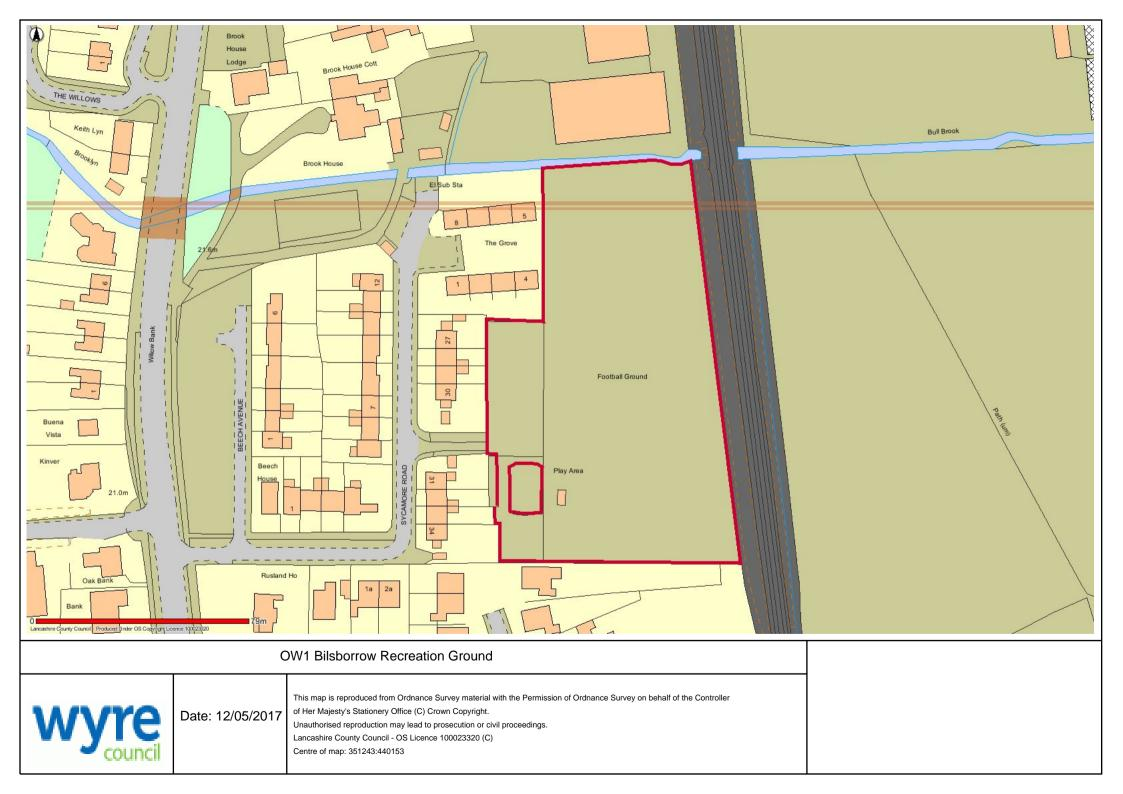
This map is reproduced from Ordnance Survey material with the Permission of Ordnance Survey on behalf of the Controller of Her Majesty's Stationery Office (C) Crown Copyright.

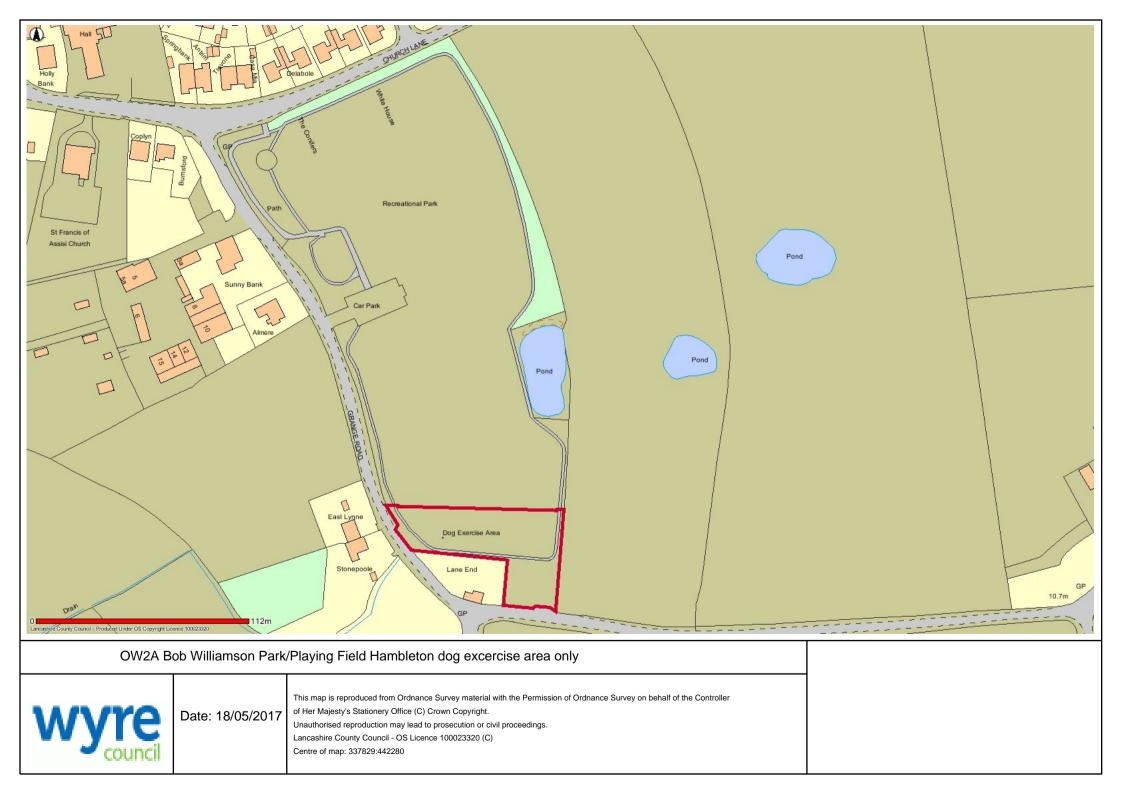
Unauthorised reproduction may lead to prosecution or civil proceedings.

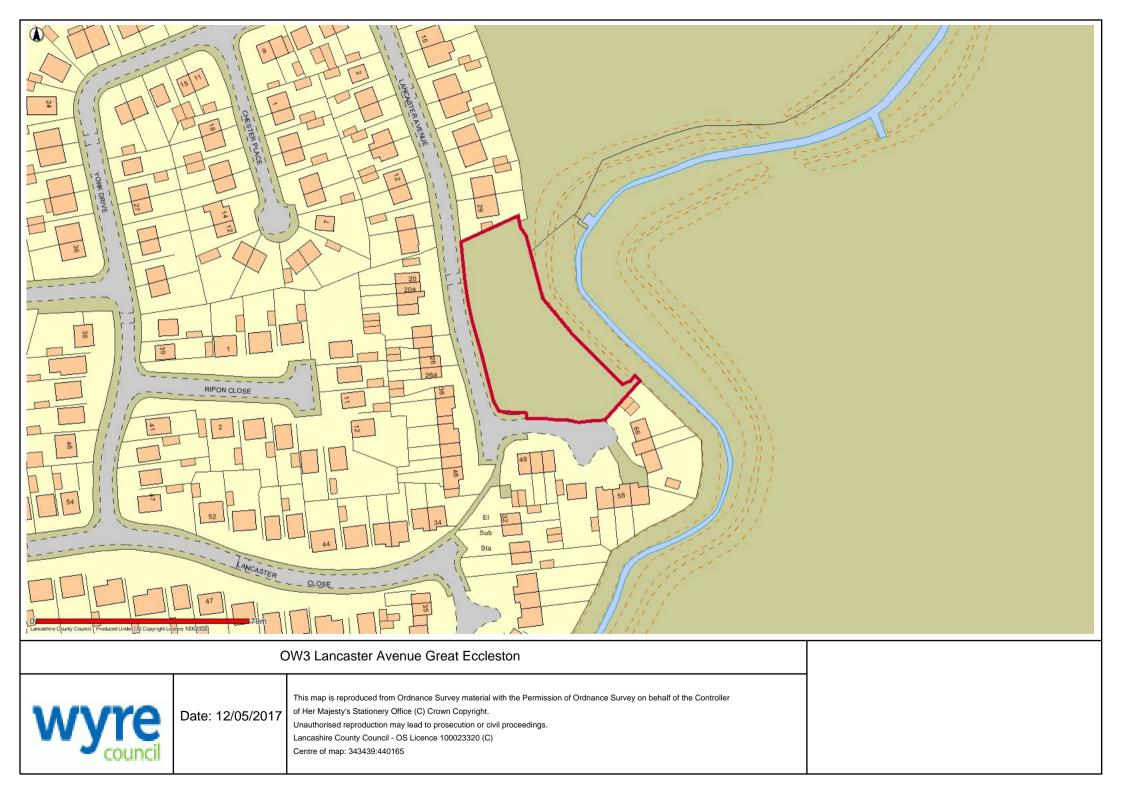
Lancashire County Council - OS Licence 100023320 (C)

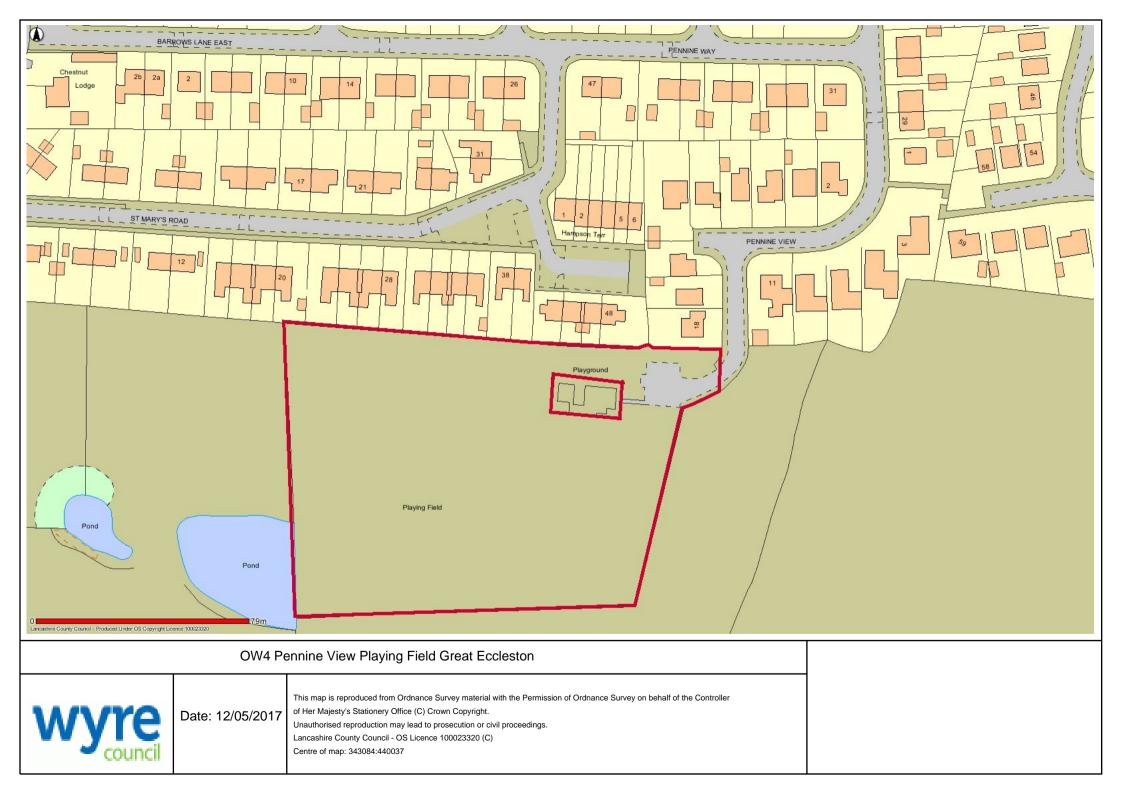
Centre of map: 348676:445630

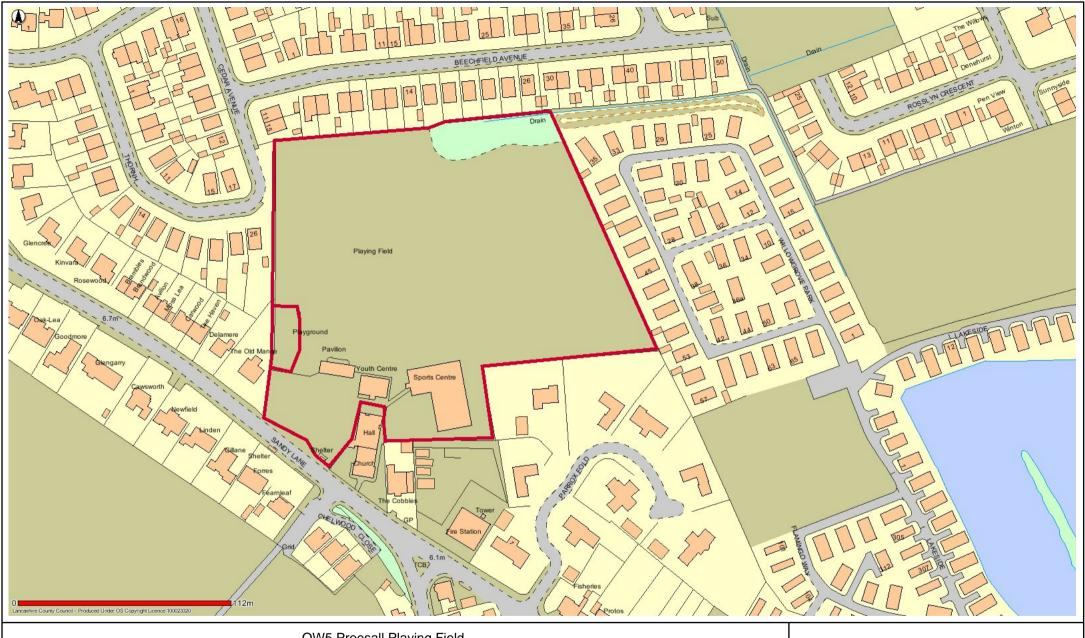












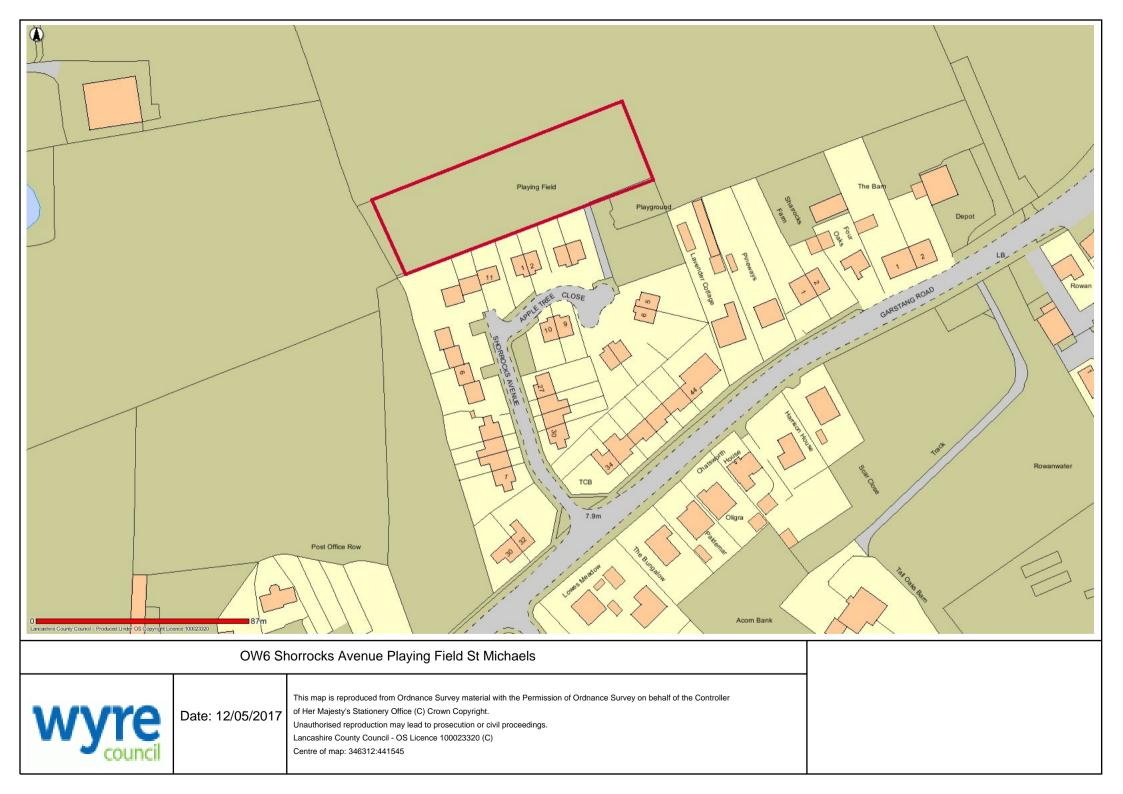
#### **OW5 Preesall Playing Field**

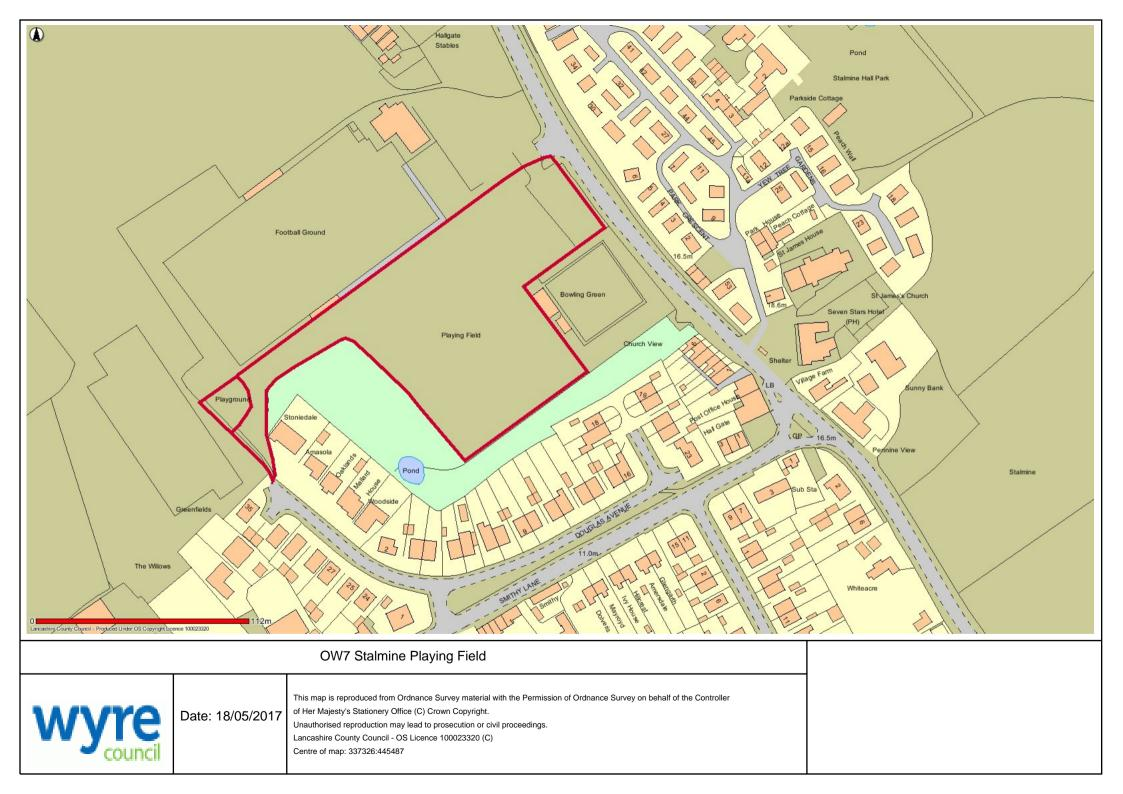
wyre Date: 18/05/2017

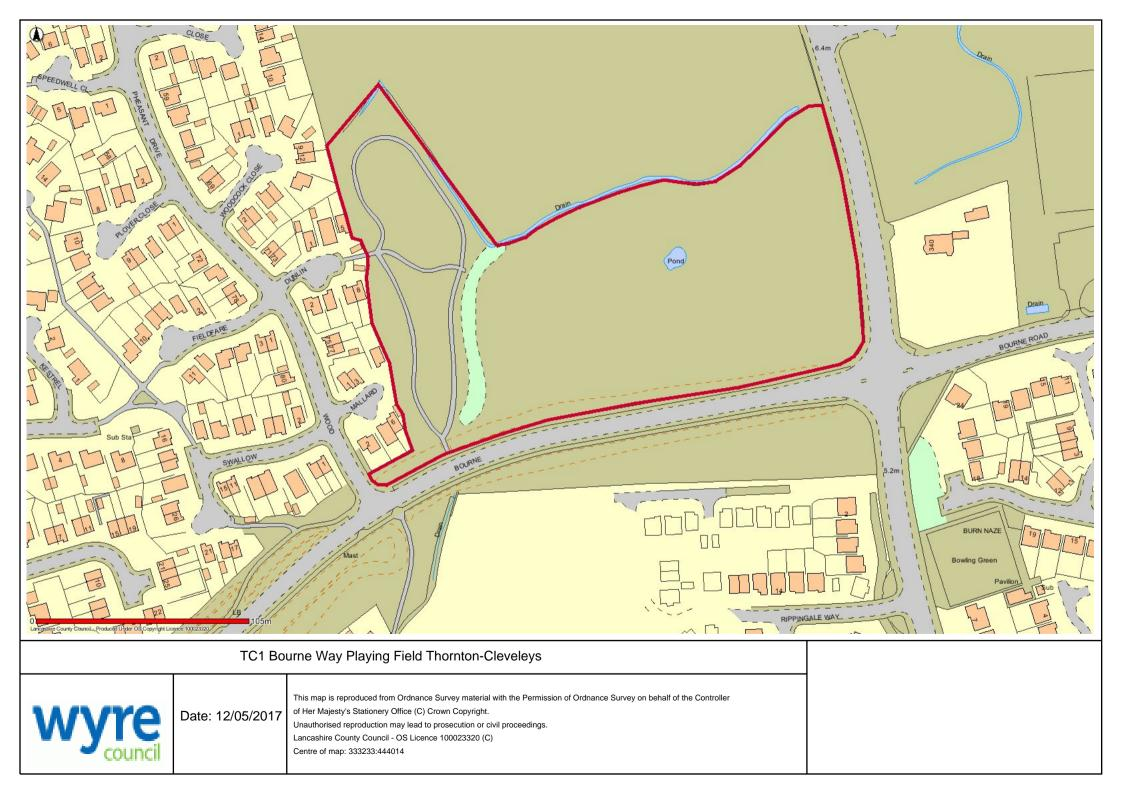
This map is reproduced from Ordnance Survey material with the Permission of Ordnance Survey on behalf of the Controller of Her Majesty's Stationery Office (C) Crown Copyright. Unauthorised reproduction may lead to prosecution or civil proceedings.

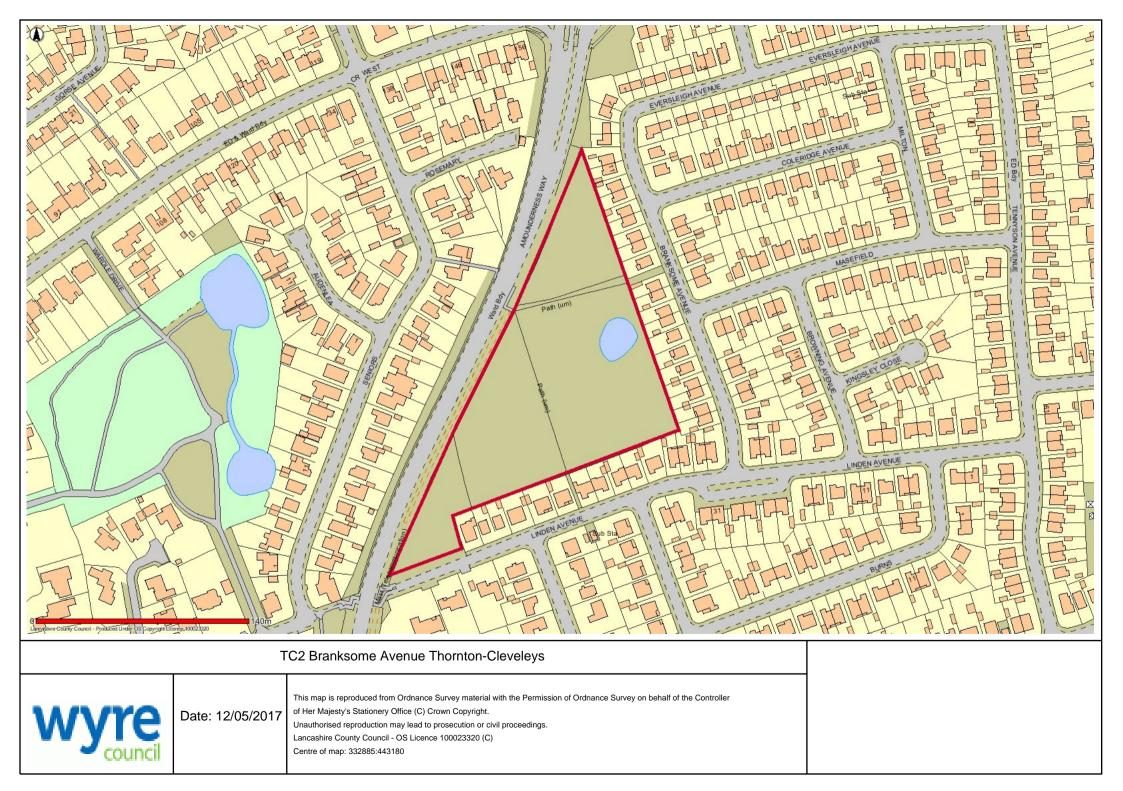
Lancashire County Council - OS Licence 100023320 (C)

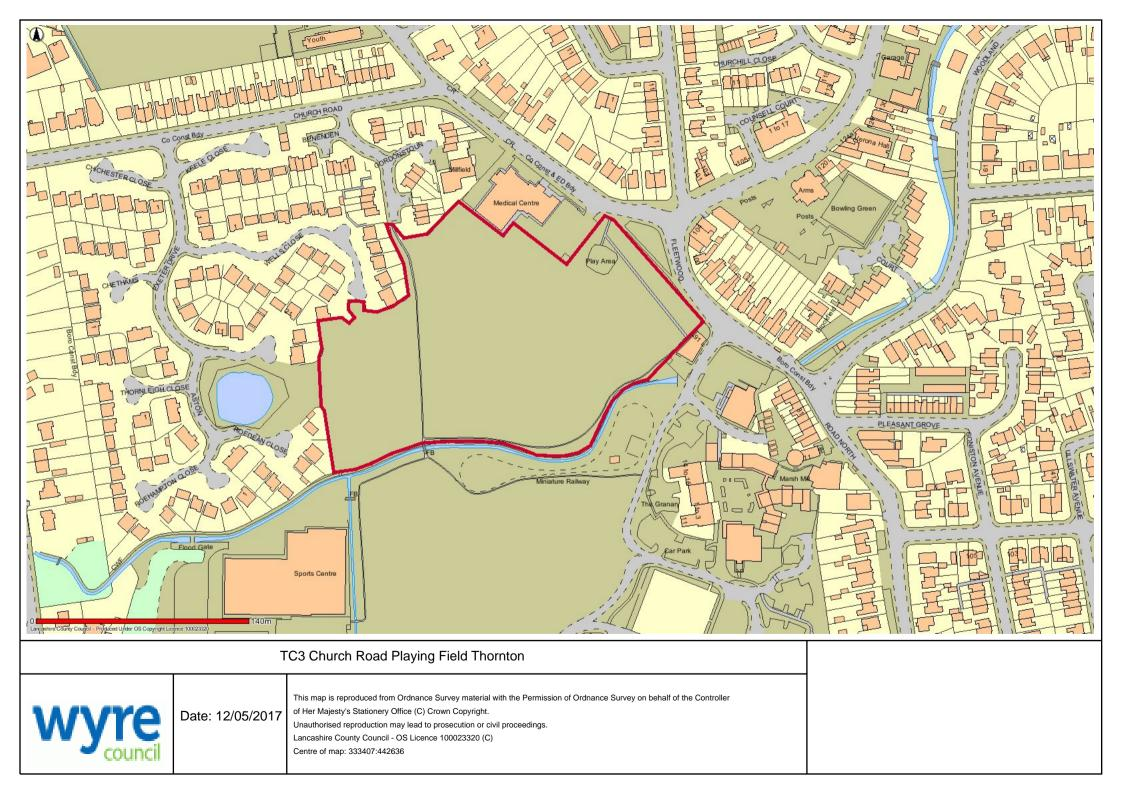
Centre of map: 336323:448206

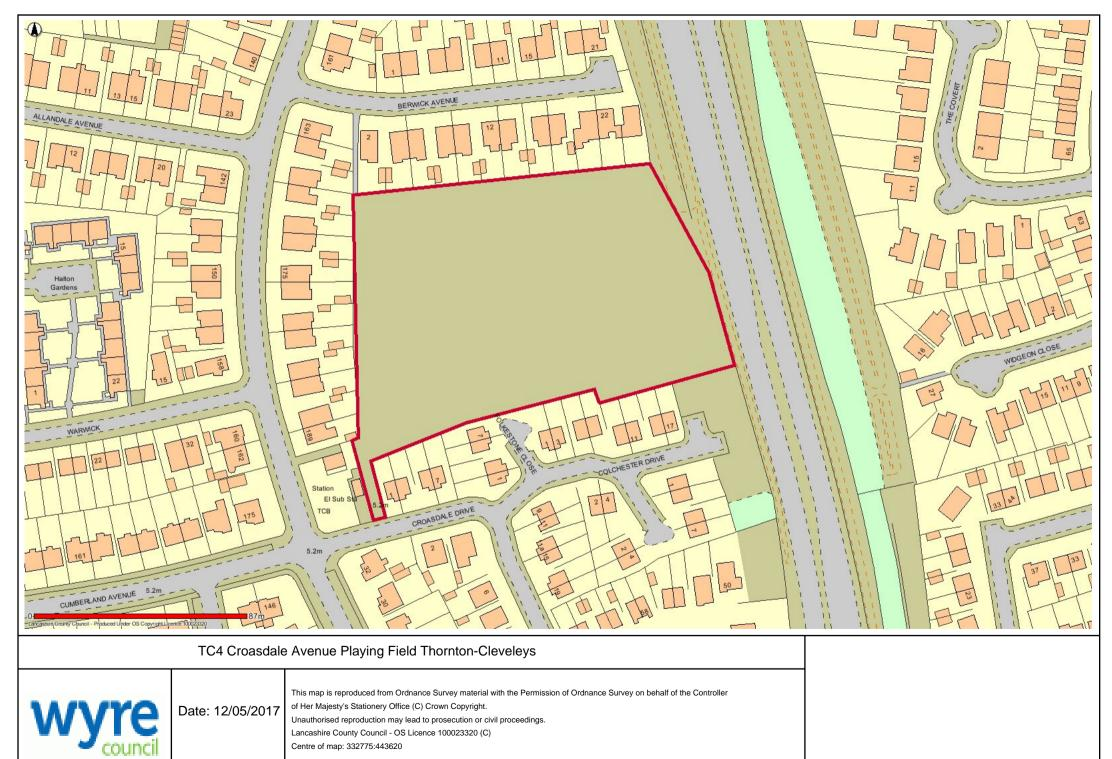




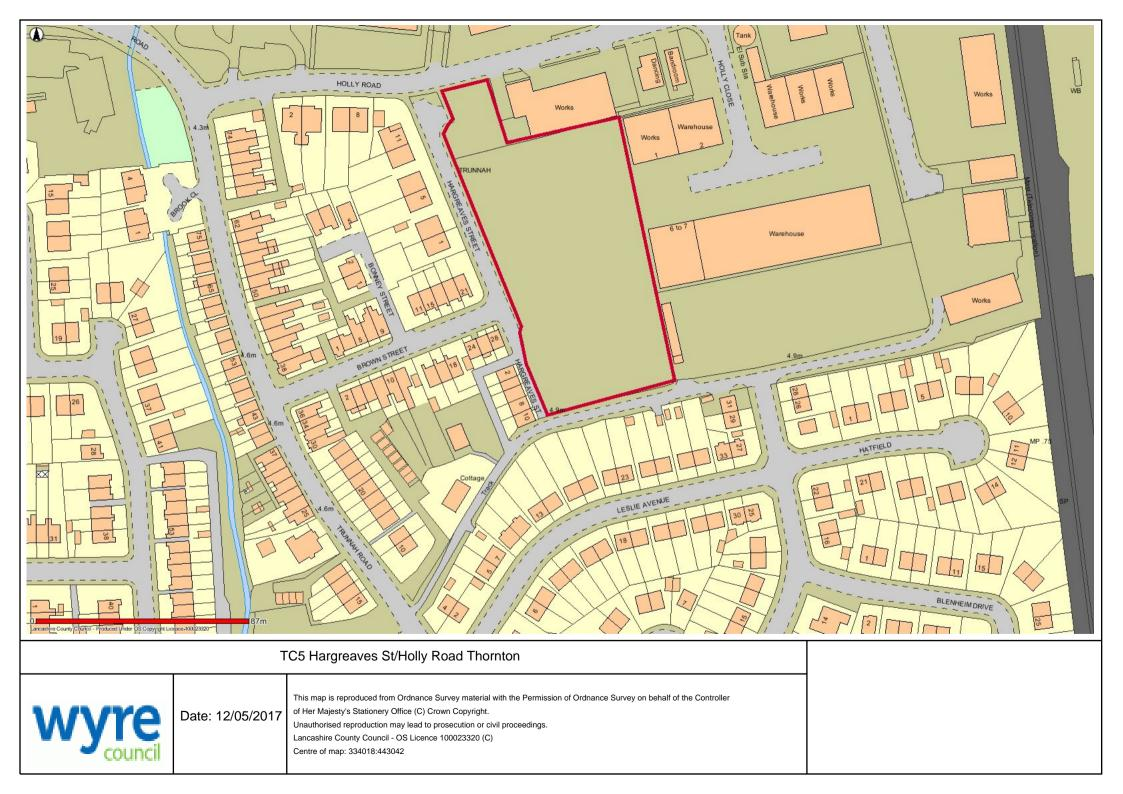


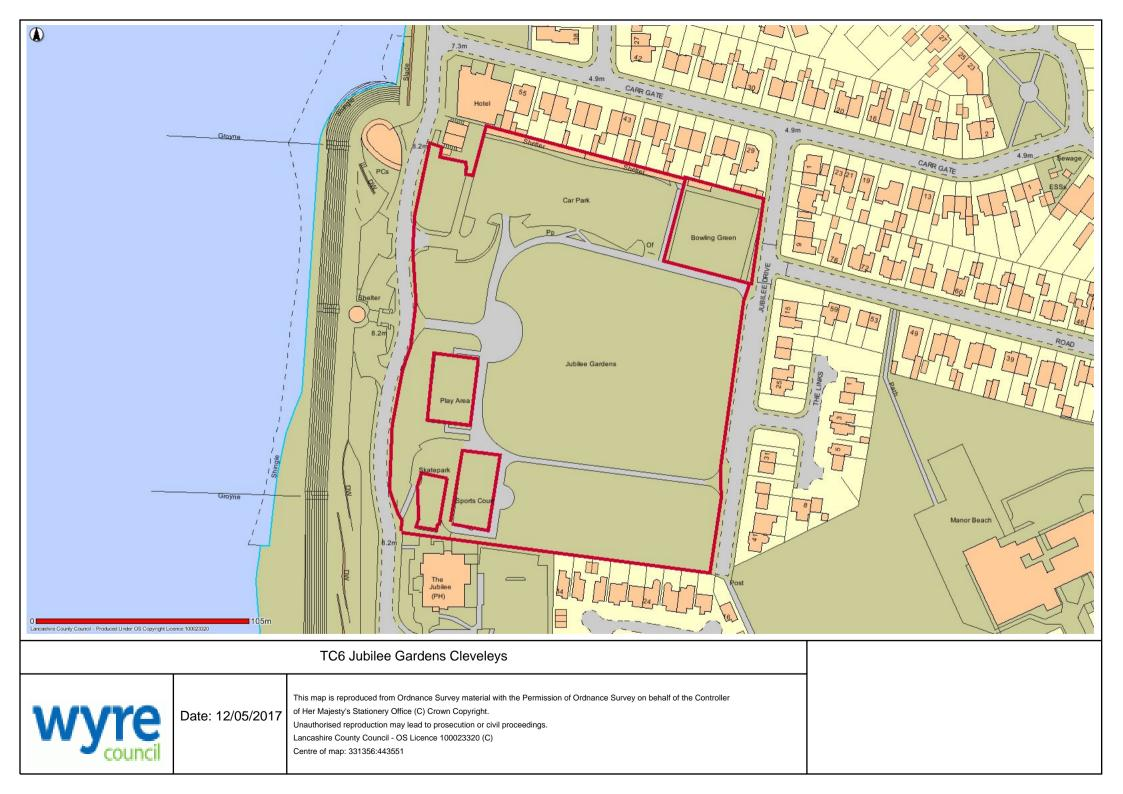


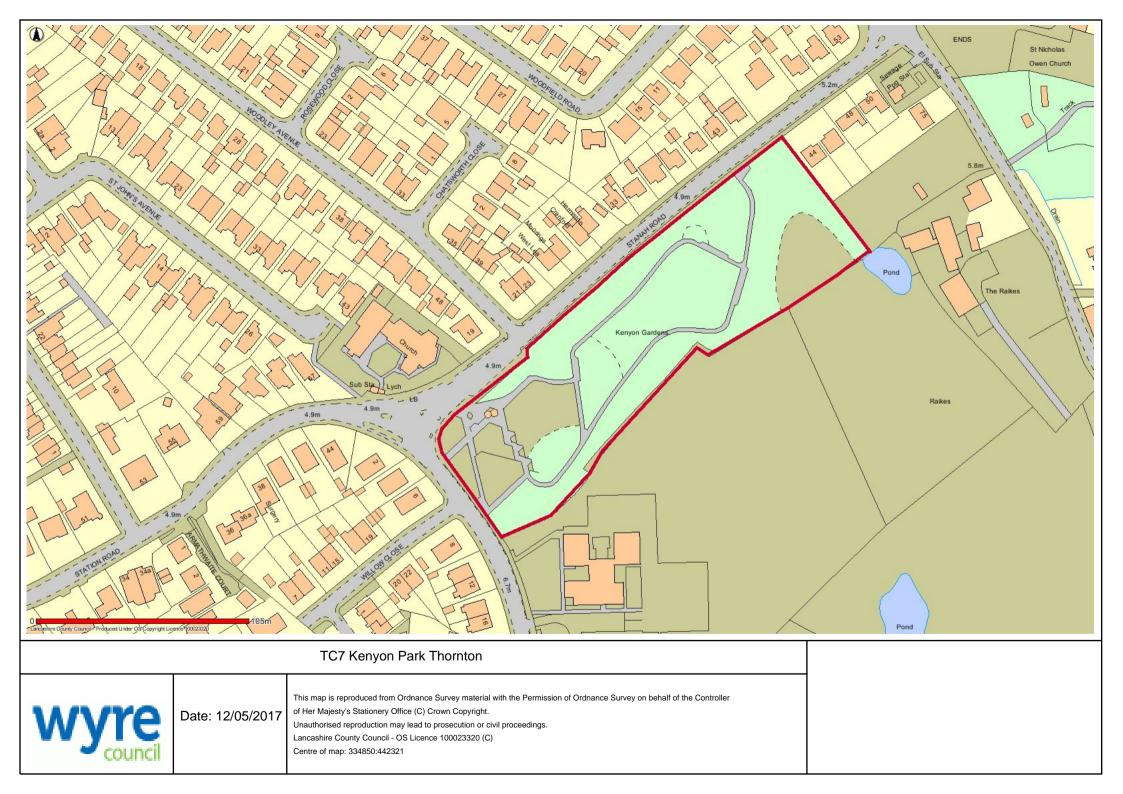


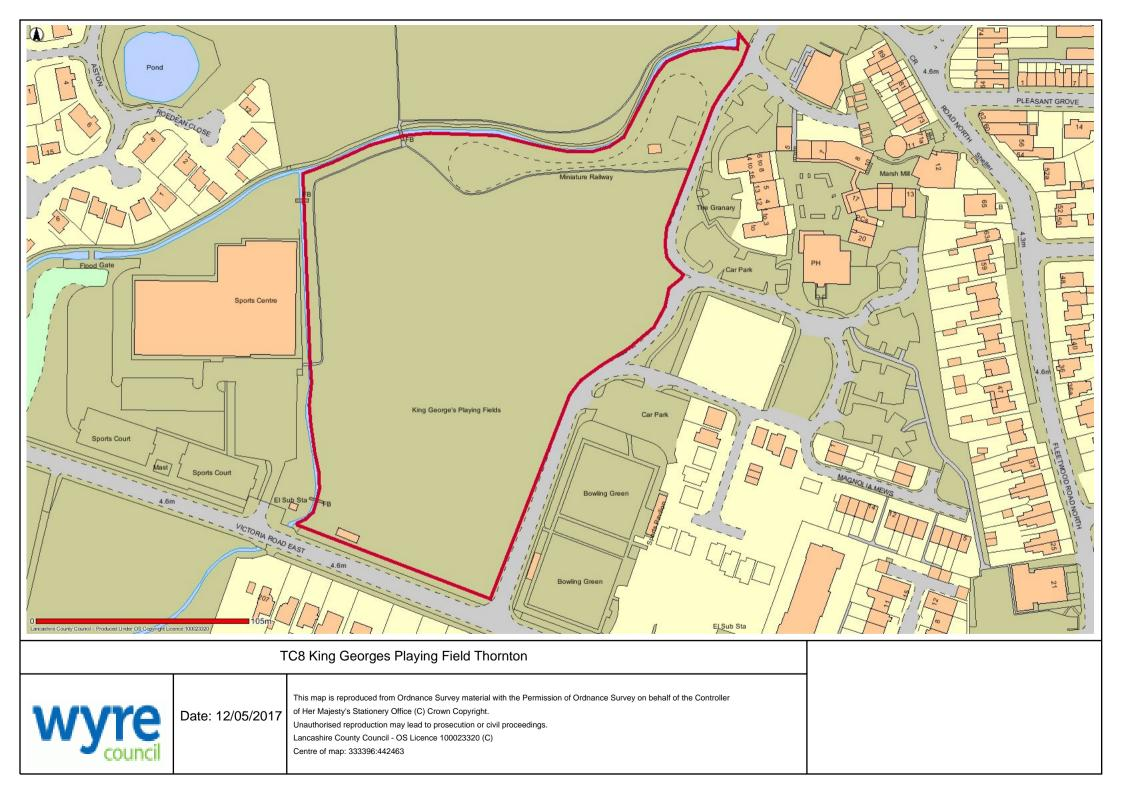


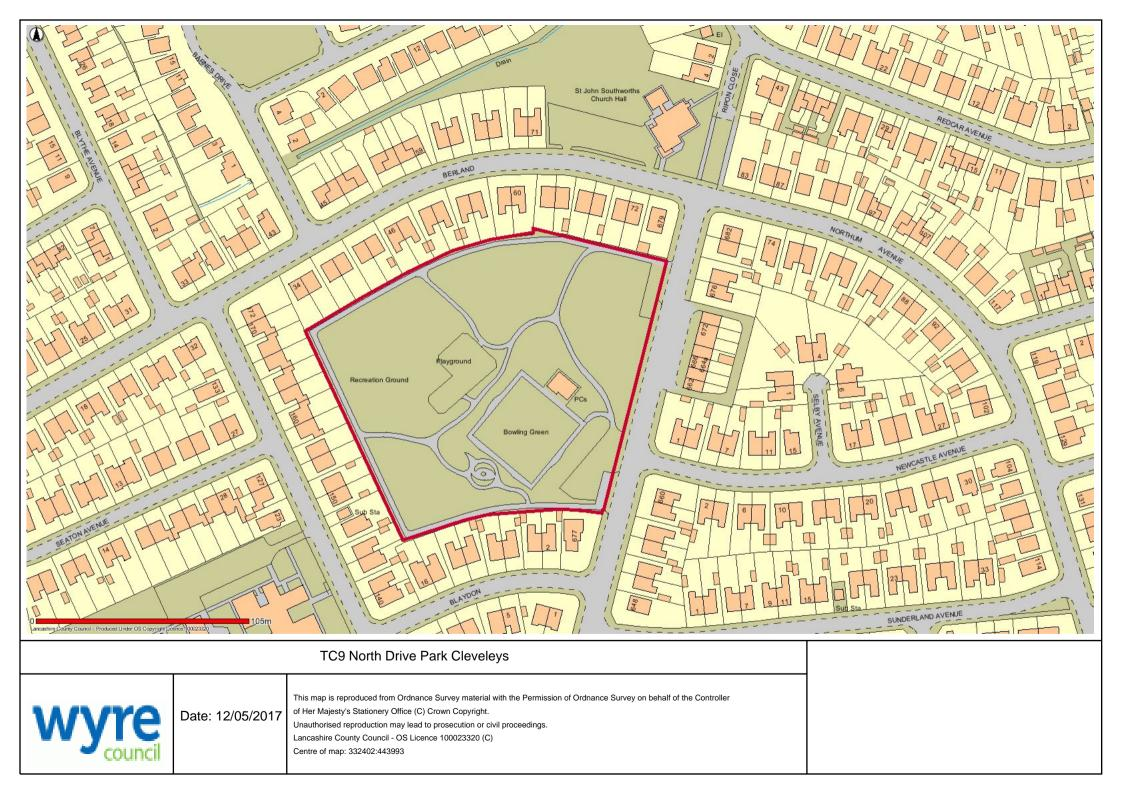
Centre of map: 332775:443620

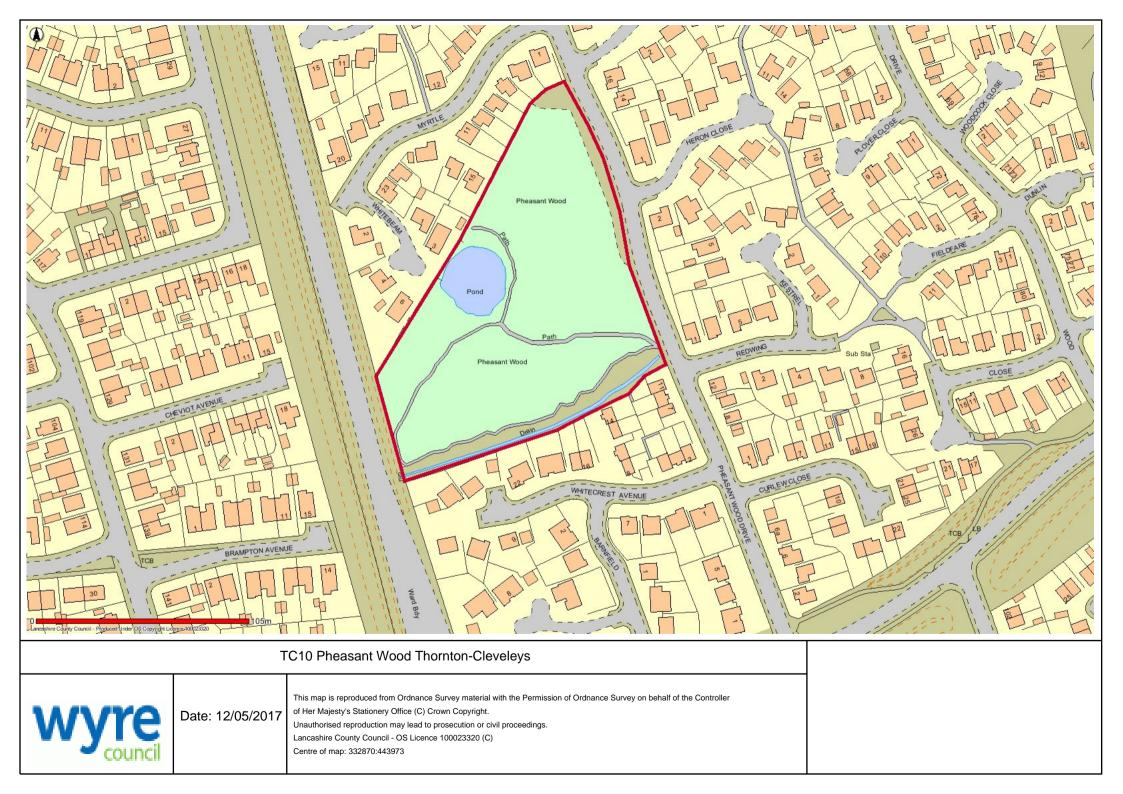


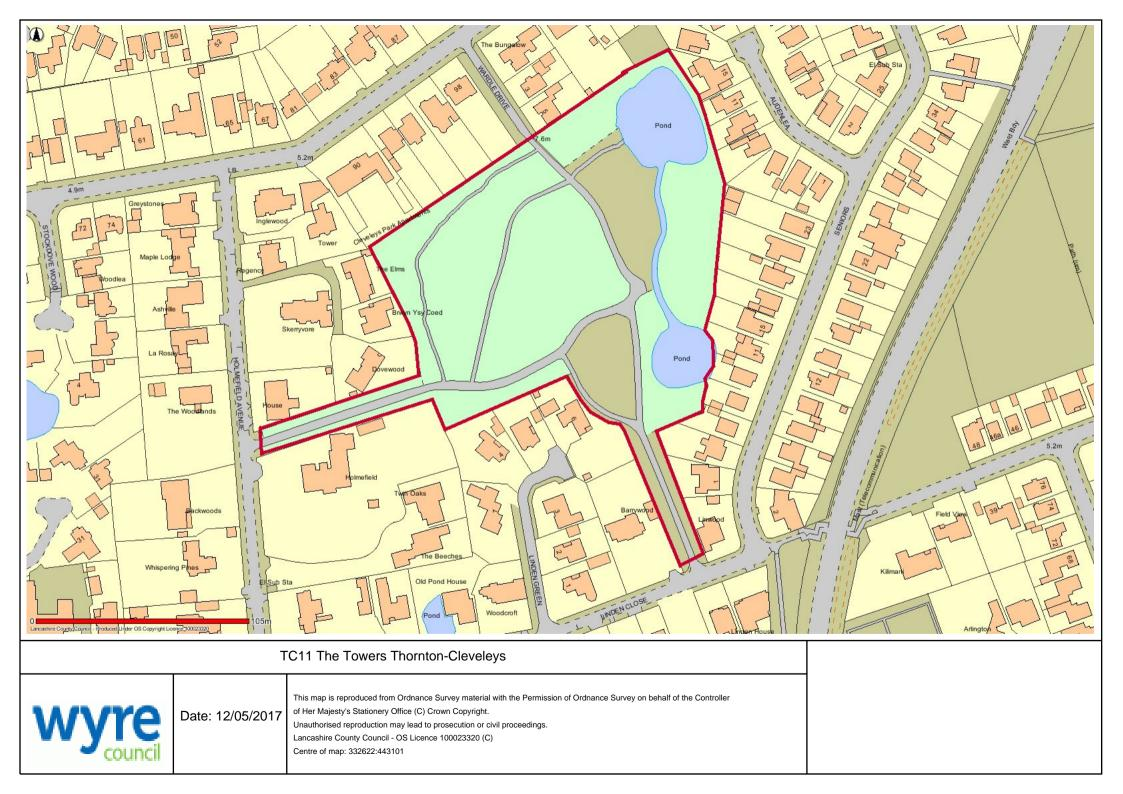


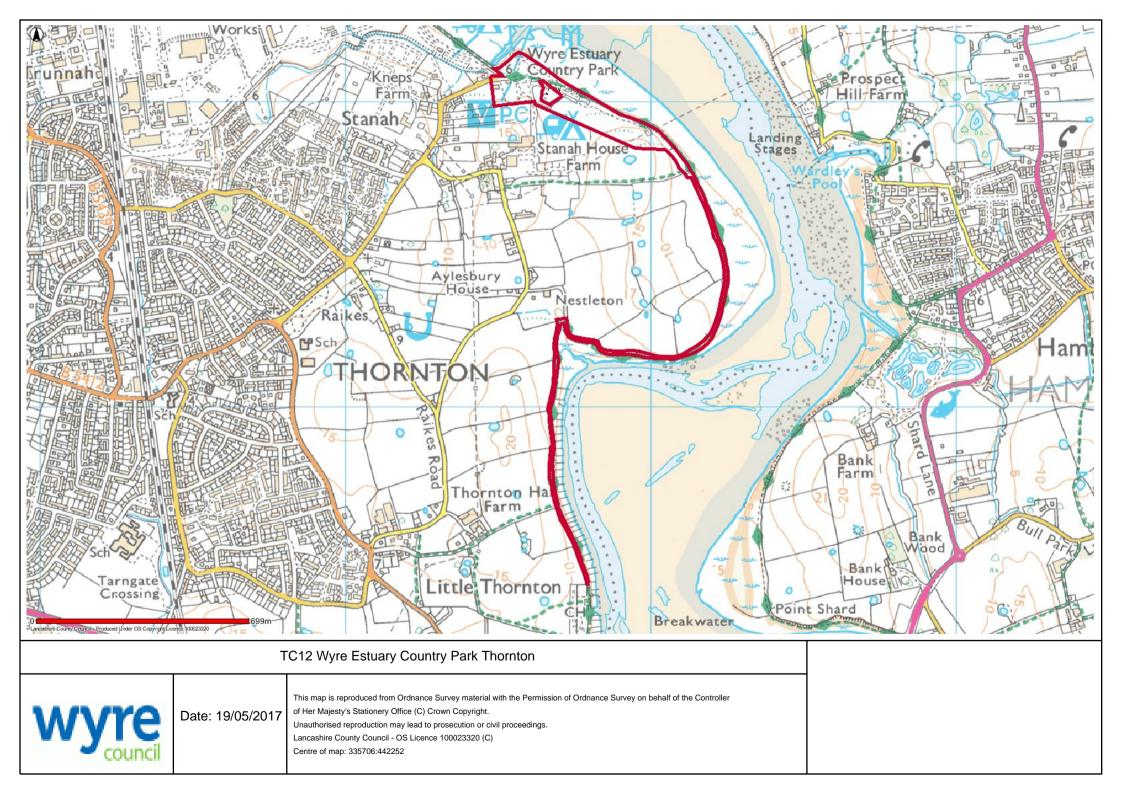










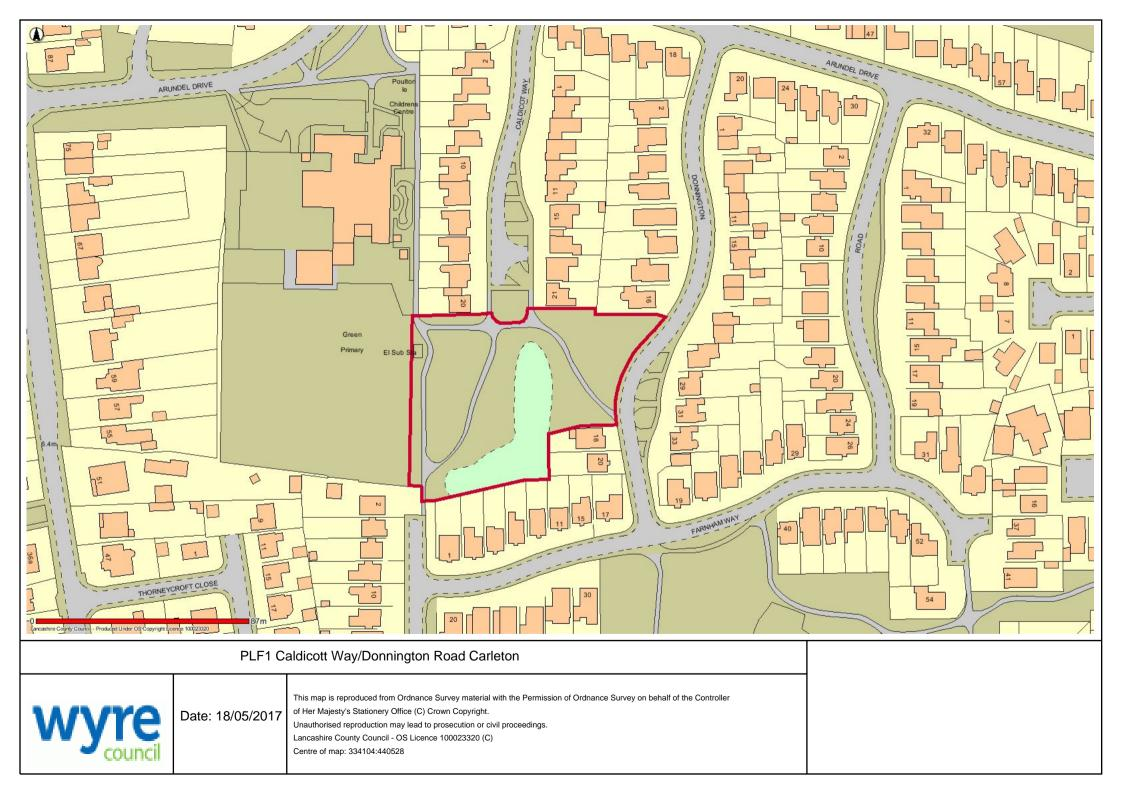


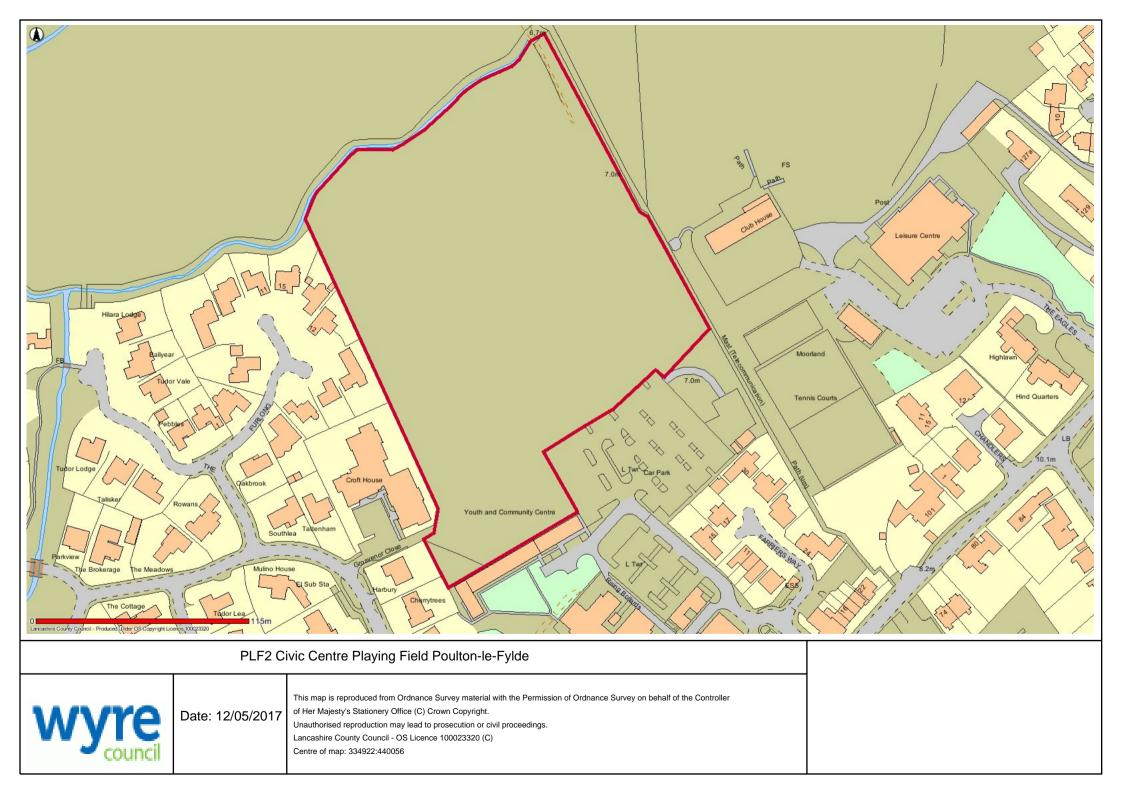


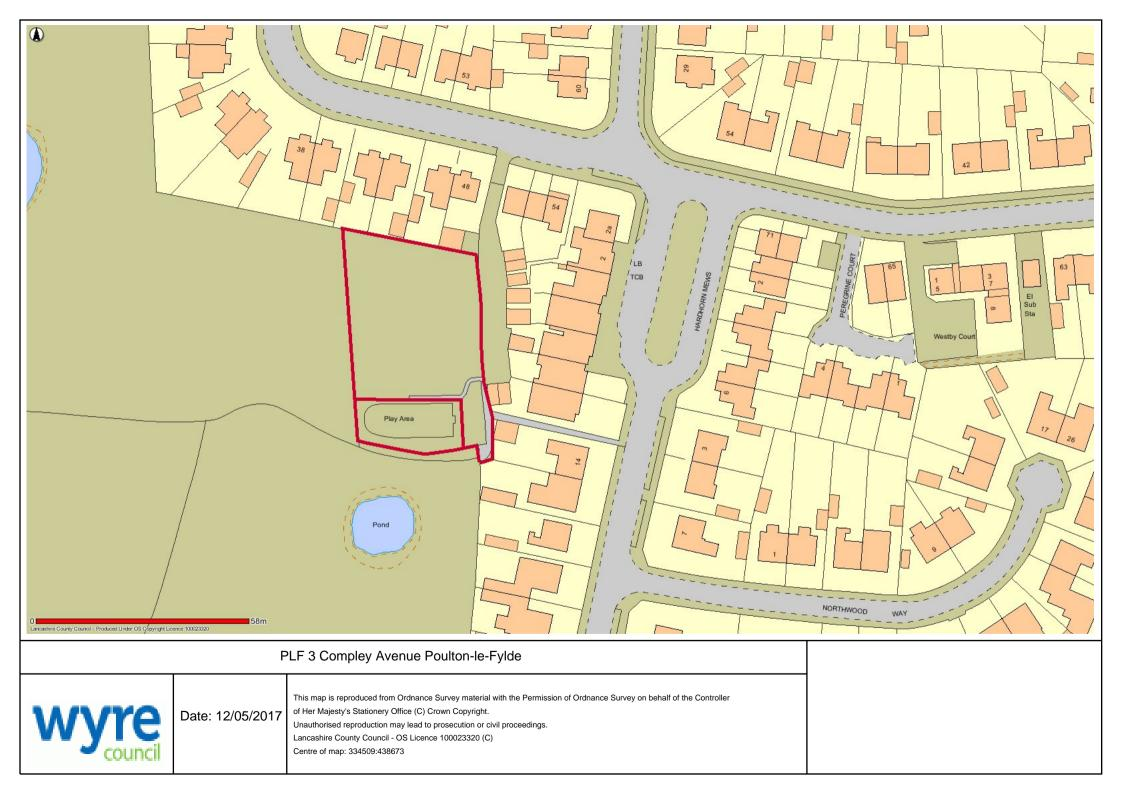
Unauthorised reproduction may lead to prosecution or civil proceedings.

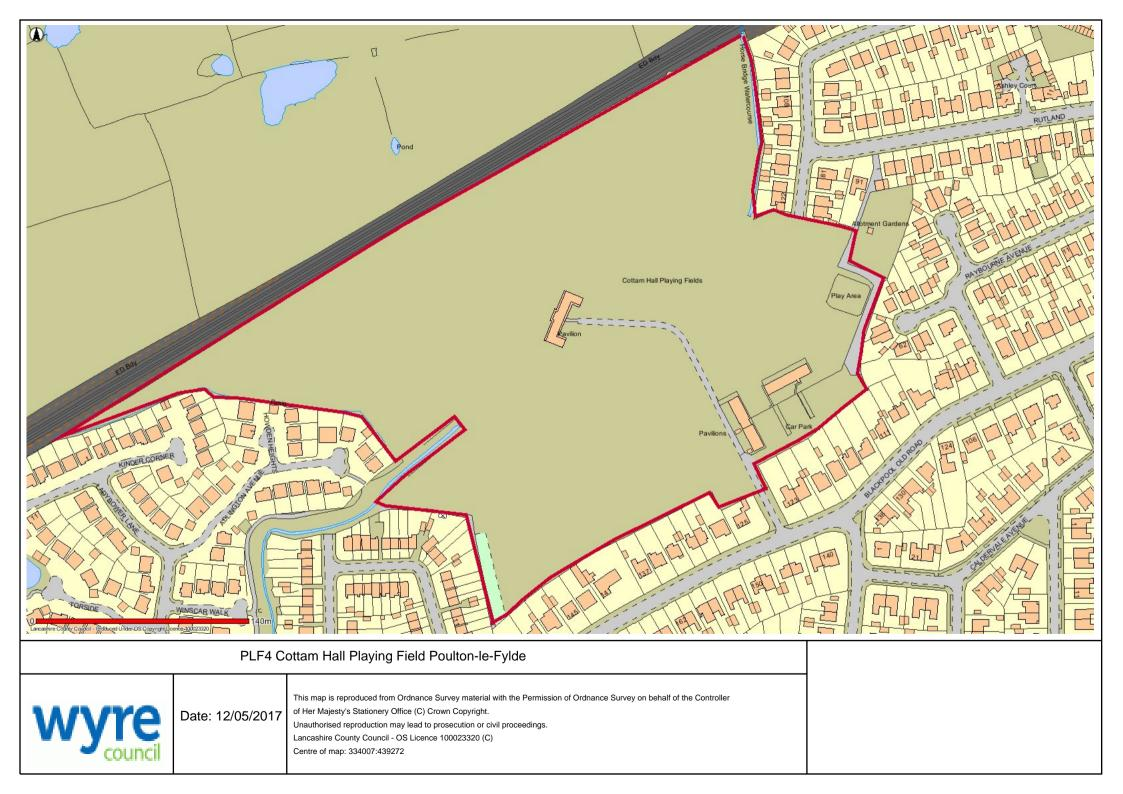
Lancashire County Council - OS Licence 100023320 (C)

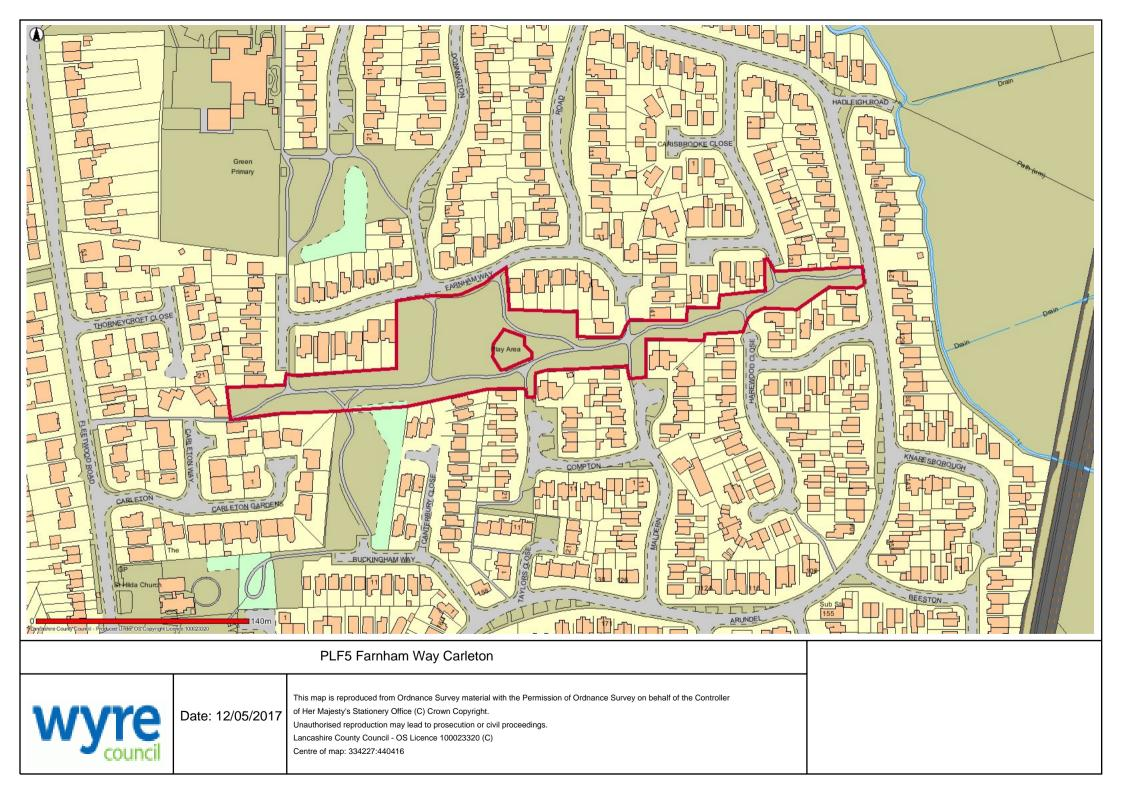
Centre of map: 331368:443150

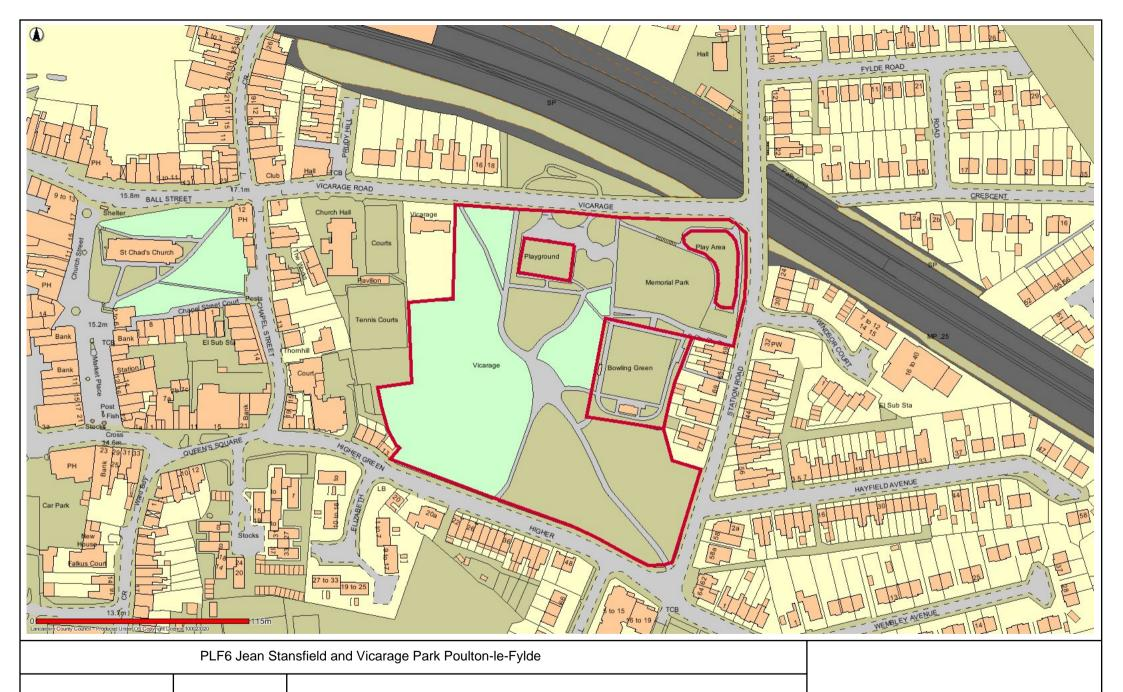












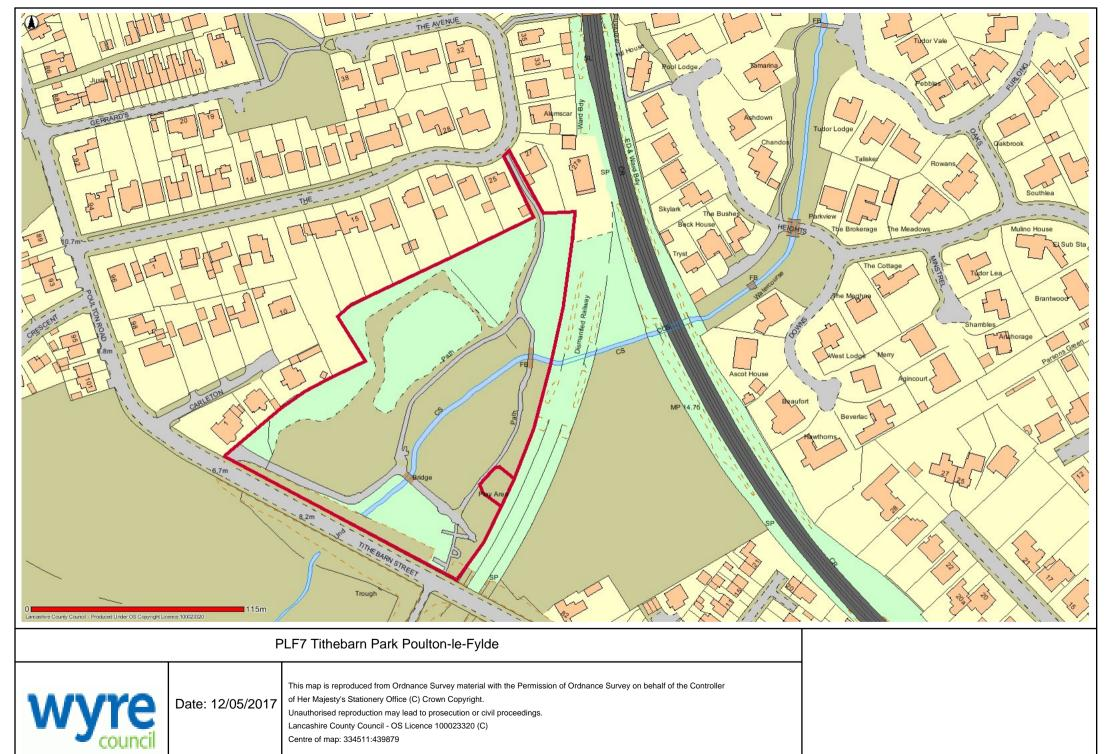
This map is reproduced from Ordnance Survey material with the Permission of Ordnance Survey on behalf of the Controller

Date: 12/05/2017 of Her Majesty's Stationery Office (C) Crown Copyright.

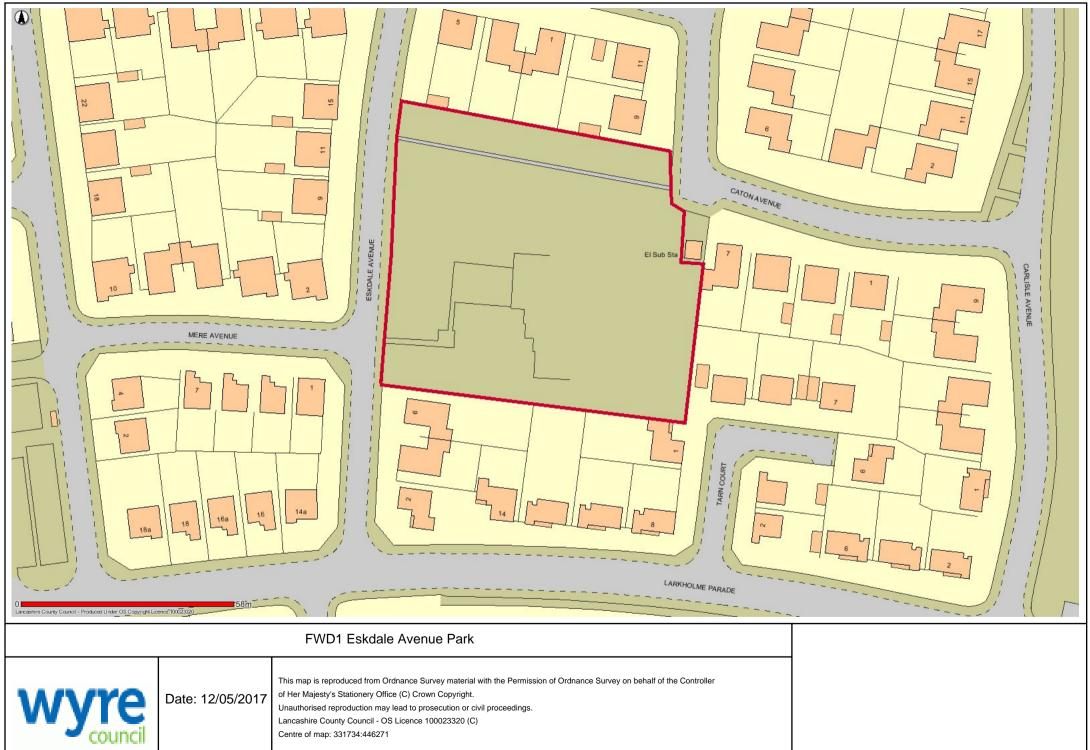
Unauthorised reproduction may lead to prosecution or civil proceedings. Lancashire County Council - OS Licence 100023320 (C)

Centre of map: 335052:439412

wyre



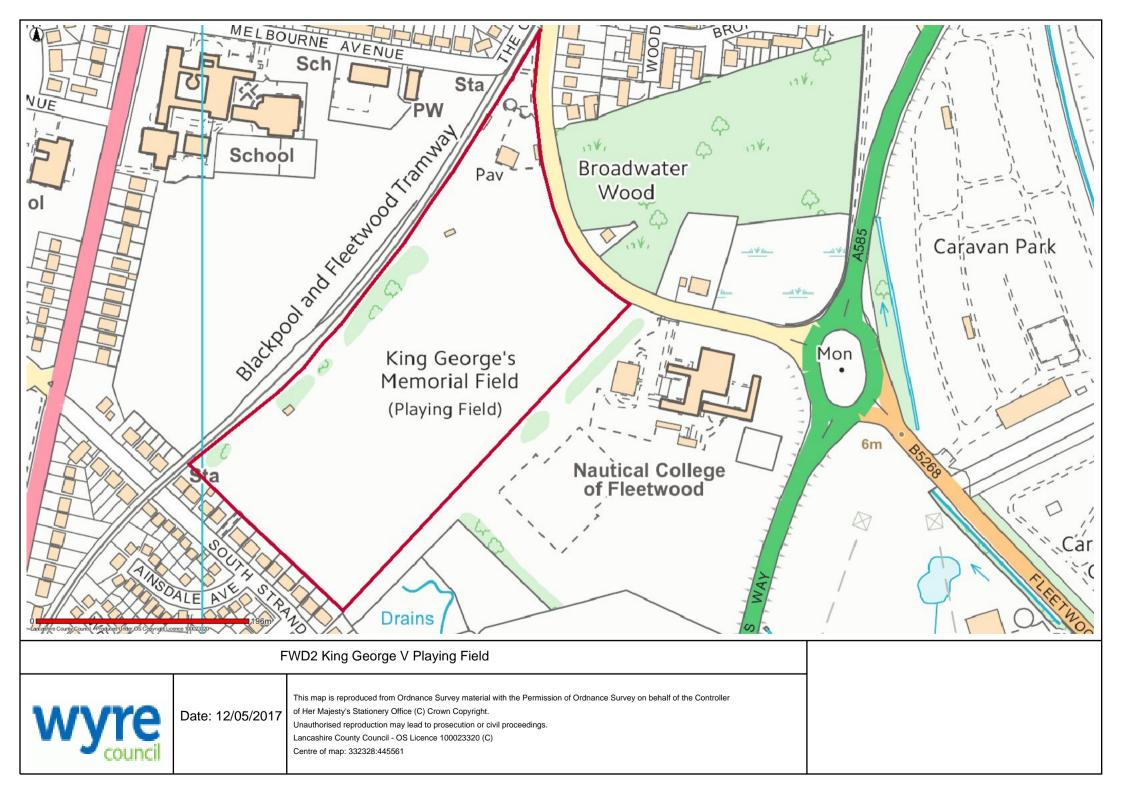
Centre of map: 334511:439879

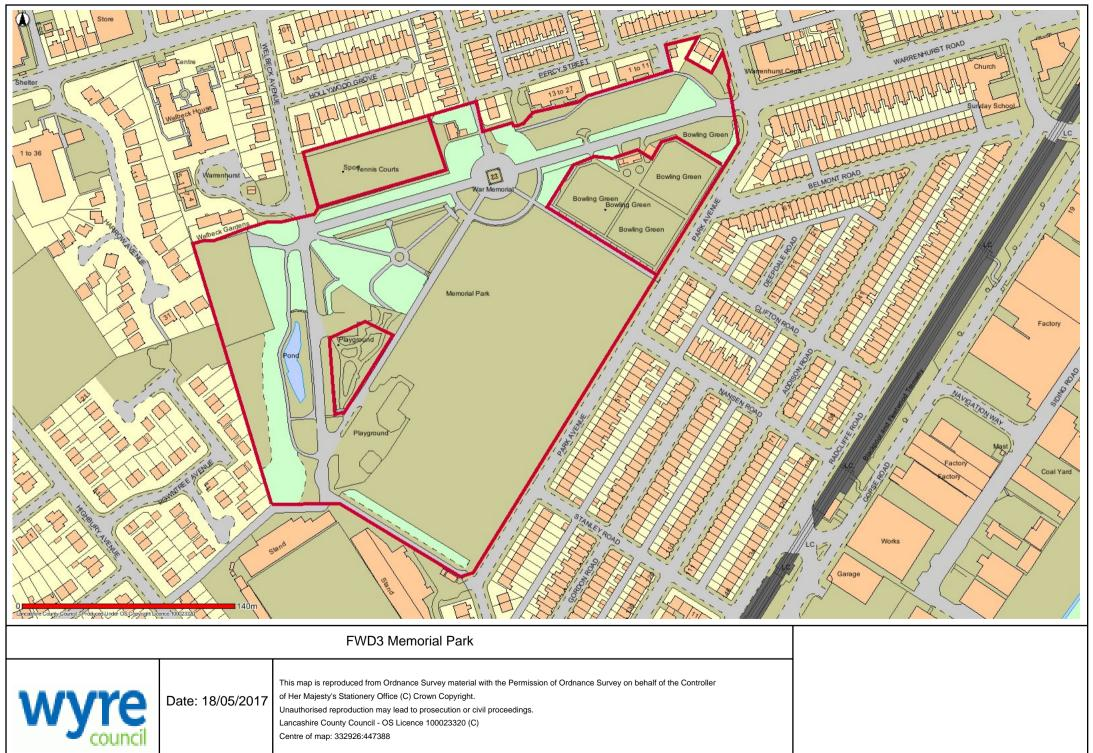


of Her Majesty's Stationery Office (C) Crown Copyright.

- Unauthorised reproduction may lead to prosecution or civil proceedings.
- Lancashire County Council OS Licence 100023320 (C)

Centre of map: 331734:446271

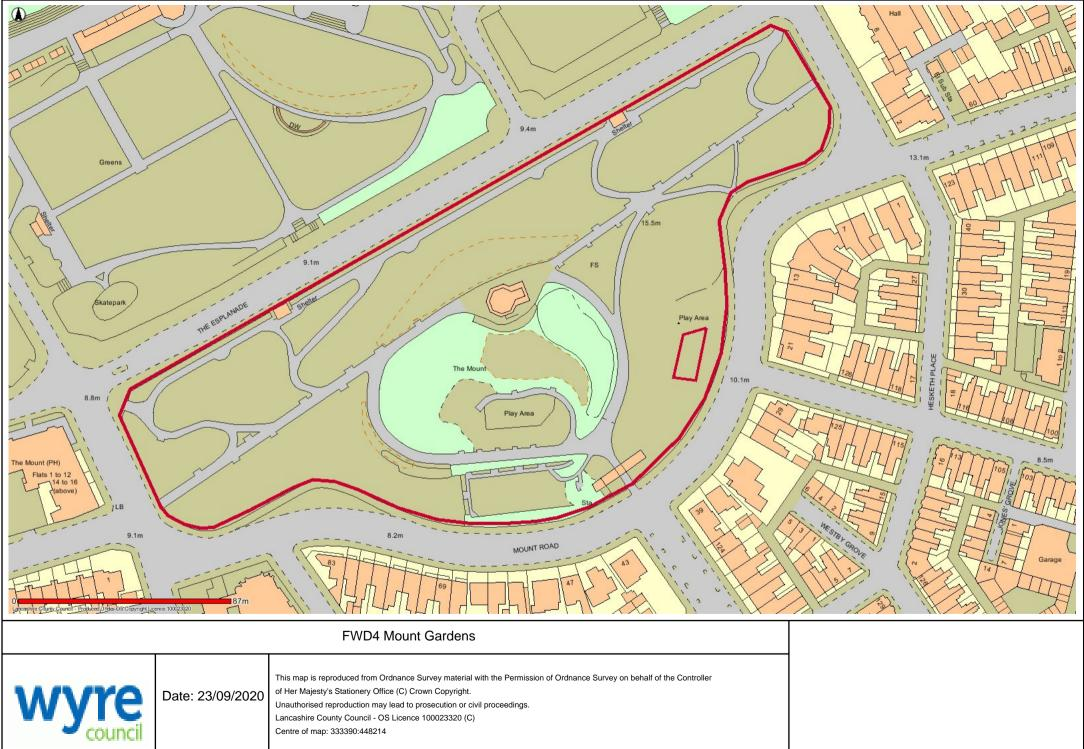




of Her Majesty's Stationery Office (C) Crown Copyright. Date: 18/05/2017

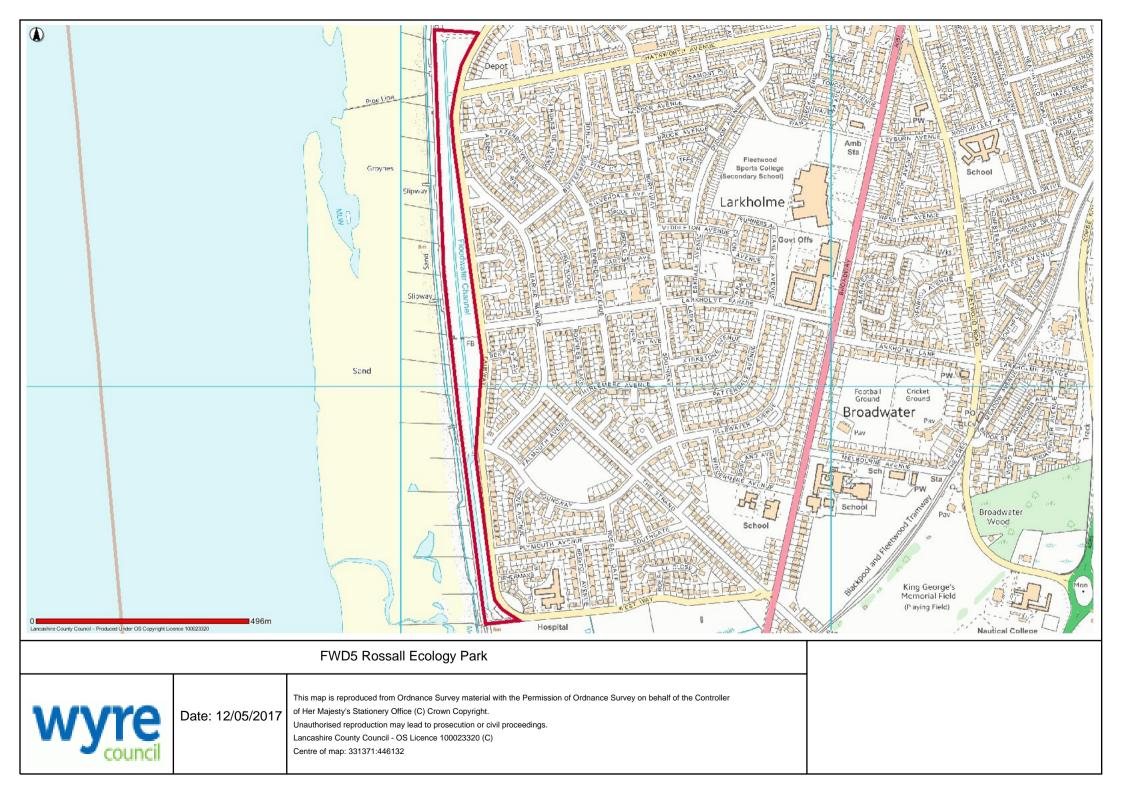
- Unauthorised reproduction may lead to prosecution or civil proceedings.
- Lancashire County Council OS Licence 100023320 (C)

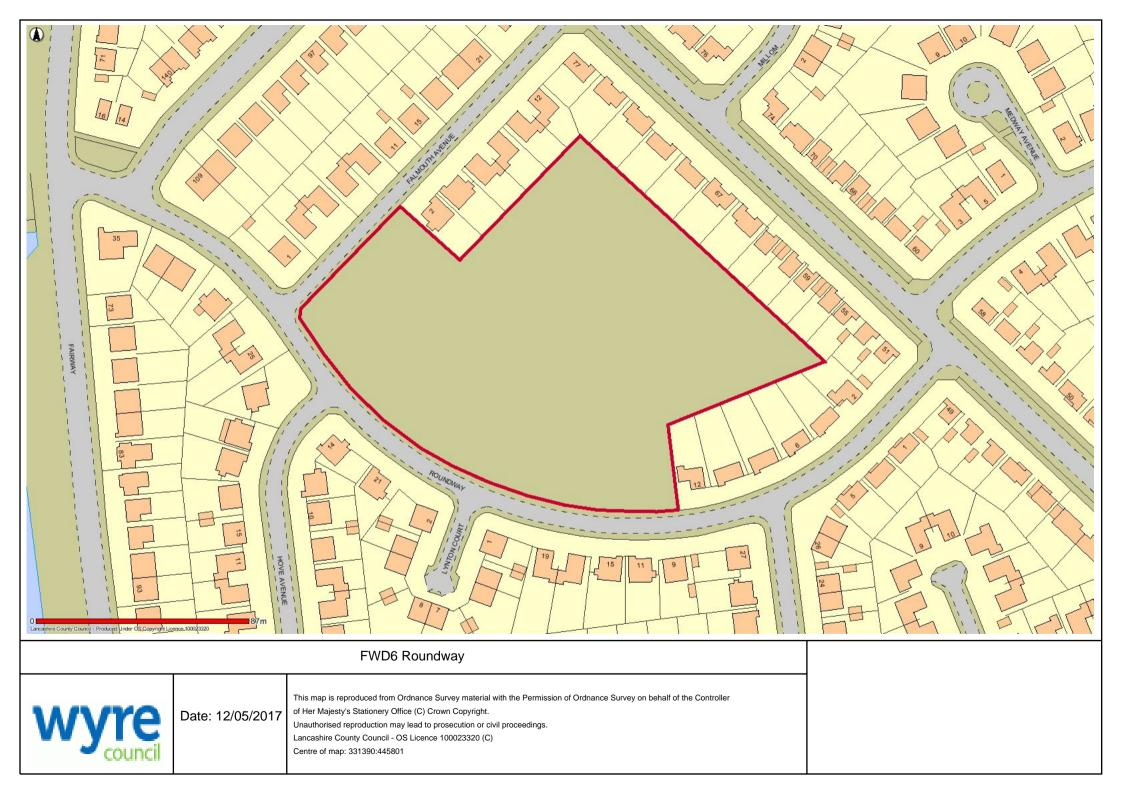
Centre of map: 332926:447388



Lancashire County Council - OS Licence 100023320 (C)

Centre of map: 333390:448214







Date: 19/05/2017 This map is reproduced from Ordnance Survey material with the Permission of of Her Majesty's Stationery Office (C) Crown Copyright. Unauthorised reproduction may lead to prosecution or civil proceedings.

Lancashire County Council - OS Licence 100023320 (C)

Centre of map: 333343:448396

Wy

e

